

Village of Marwayne

Agenda
Regular Village Council Meeting Monday, June 8, 2020 @ 7:00 PM **Zoom Video Conferencing**

			Page
1	CALL	. TO ORDER	
2	ADO	PTION OF AGENDA	
	2.1	June 8th, 2020 Regular Village Council Meeting Agenda	
		Be it resolved that the June 8th, 2020 Regular Village Council Meeting Agenda be approved as presented.	
3	ADO	PTION OF MINUTES	
	3.1	May 25th, 2020 Regular Village Council Meeting Minutes	4 - 7
		Be it resolved that the May 25th, 2020 Regular Village Council Meeting Minutes be approved as presented.	
4	PUBI	LIC HEARING	
	4.1	June 22nd, 2020 Municipal Development Plan (MDP) and Land Use Bylaw (LUB) Amendments	8
		Be it resolved that the Village of Marwayne schedule a public hearing for Bylaw 579-20, being the Village's Municipal Development Plan on June 22nd, 2020 at 7:00 p.m. and a public hearing for Bylaw 578-20, being amendments to the Village's Land Use Bylaw on June 22nd, 2020 at 7:15 p.m. via Zoom Video Conferencing.	
5	KEY	STRATEGY: ADDRESSING SERVICE NEEDS	
	5.1	Public Works Report	9 - 17
		Be it resolved that the Public Works Foreman Report be received as information.	
	5.2	Regional Water Operator Report	18 - 19
		Be it resolved that the Regional Water Operator Report be received as information.	
6	KEY	STRATEGY: PLANNING FOR GROWTH & CHANGE	
	6.1	May 27th, 2020 Letter from Conoco Phillips	20 - 62
		Be it resolved that the May 27th, 2020 Letter from Conoco Phillips be	

received as information.

7	KEY :	STRATEGY: PURSUING OPERATIONAL & ORGANIZATIONAL EXCELLENCE	
	7.1	Water Well Decommissioning	63 - 67
		Be it resolved that the Water Well Decommissioning Update be received as information.	
	7.2	FCM Asset Management Grant Funding Opportunity	68 - 70
		Be it resolved that the Village of Marwayne submit an application under the FCM Asset Management Program through our consultant Infrastructure Solutions.	
8	ADMI	NISTRATIVE REPORTS	
	8.1	Councillor Reports	71 - 73
		Be it resolved that the following Councillor Reports be received as information: • May 26th, 2020 Vermilion River Regional Waste Management	
		Services Commission Meeting Minutes	
	8.2	Chief Administrative Officer Report	74 - 83
		Be it resolved that the Chief Administrative Officer Report be received as information.	
9	FINA	NCIAL	
	9.1	Cheque Distribution Report	84
		Be it resolved that the Cheque Distribution Report be received as information.	
	9.2	May 2020 Utility Bill Report	85
		Be it resolved that the May 2020 Utility Bill Report be received as information.	
10	CORI	RESPONDENCE AND INFORMATION	
	10.1	Municipal Governance during the COVID-19 Pandemic Frequently Asked Questions	86 - 88
		Be it resolved that the May 29th, 2020 Frequently Asked Questions document be received as information.	
	10.2	Elected Officials Education Program Course Offerings	89

Be it resolve that the Elected Officials Education Program Course Offerings be received as information.

11	CONFIDENTIAL ITEMS	
	11.1 FOIP Section 24 (1) - Advice from Officials	90 - 91
12	NEXT MEETING	
	12.1 June 22nd, 2020 via Zoom Video Conferencing	
13	ADJOURNMENT	



Minutes of the Regular Meeting of the Council of the Village of Marwayne

In the Province of Alberta, held on Monday May 25th, 2020 Commencing at 7:00 PM via Zoom Video Conferencing

PRESENT

Mayor Cheryle Eikeland
Deputy Mayor Ashley Rainey
Councillors Rod McDonald, Tara Lawrence and Chris Neureuter
Chief Administrative Officer Shannon Harrower

1. CALL TO ORDER

Mayor C. Eikeland called the May 25^{th} , 2020 Village of Marwayne Council Meeting to order at 7:16 p.m.

2. ADOPTION OF AGENDA

May 25th, 2020 Regular Council Meeting Agenda

2020-05-22

Moved By Councillor R. McDonald

Be it resolved that the May 25th, 2020 Regular Village of Marwayne Council Meeting Agenda be approved with the following additions as presented.

CARRIED

3. ADOPTION OF MINUTES

May 4th, 2020 Regular Council Meeting Minutes

2020-05-23

Moved By Councillor T. Lawrence

Be it resolved that the May 4th, 2020 Village of Marwayne Council Meeting Minutes be approved as presented.

CARRIED

4. KEY STRATEGY: ADDRESSING SERVICE NEEDS

Regional Water Operator Report

2020-05-24

Moved By Deputy Mayor A. Rainey

Be it resolved that the Regional Water Operator Report be received as information.

CARRIED

Public Works Foreman Report

2020-05-25

Moved By Councillor R. McDonald

Be it resolved that the Public Works Foreman Report be received as information.

CARRIED



Village of Marwayne Box 113, 210 2nd Ave N Marwayne, AB T0B 2X0

780-847-3962 P 780-847-3324 F marwayne@mcsnet.ca

marwayne.ca

5. KEY STRATEGY: SAFE & CARING COMMUNITY

2020 AUMA Convention Attendee Survey

2020-05-26

Moved By Deputy Mayor A. Rainey

Be it resolved that the 2020 AUMA Convention Attendee Survey be received as information.

CARRIED

Declaration of Seniors Week

2020-05-27

Moved By Councillor T. Lawrence

Be it resolved that the Village of Marwayne declare June $1^{\rm st}$ to June $7^{\rm th}$, 2020 as Seniors Week

CARRIED

Walking Trail Request for Quotations

2020-05-28

Moved By Councillor R. McDonald

Be it resolved that the Village of Marwayne engage Rusway Construction to complete Phase 1 of the Walking Trail Project.

CARRIED

6. ADMINISTRATIVE REPORTS

Councillor Reports

2020-05-29

Moved By Councillor C. Neureuter

Be it resolved that the following Councillor Reports be received as information:

- February 20th and April 28th, 2020 Vermilion River Regional Waste Management Services Commission Meeting Minutes
- May 13th, 2020 Vermilion River Regional Alliance Meeting Minutes and Terms of Reference
- Pioneer Lodge Meeting Update
- Lloydminster and District Housing Meeting Update
- Northern Lights Library System Meeting Update

CARRIED

Chief Administrative Officer Report

2020-05-30

Moved By Deputy Mayor A. Rainey

Be it resolved that the Chief Administrative Officer Report be received as information.

CARRIED

2 | Page



Village of Marwayne Box 113, 210 2nd Ave N Marwayne, AB T0B 2X0

780-847-3962 P 780-847-3324 F marwayne@mcsnet.ca

marwayne.ca

7. FINANCE

2020 Municipal Sustainability Initiative (MSI) Funding

2020-05-31

Moved By Councillor T. Lawrence

Be it resolved that the May 19th, 2020 Letter from Municipal Affairs regarding 2020 MSI Funding be received as information.

CARRIED

Cheque Distribution Report

2020-05-32

Moved By Councillor R. McDonald

Be it resolved that the Accounts Payable Invoices being over \$5,000.00 but within budget be approved and authorized to be paid as presented. Be it further resolved that the Accounts Payable Invoices being less than \$5,000.00 but within budget be received as information.

CARRIED

April 2020 Utility Bill Report

2020-05-33

Moved By Deputy Mayor A. Rainey

Be it resolved that the April 2020 Utility Bill Report be received as information.

CARRIED

Monthly Financial Statement

2020-05-34

Moved By Councillor C. Neureuter

Be it resolved that the April 2020 Monthly Financial Statement be received as information.

CARRIED

8. CORRESPONDENCE

CN in your Community

2020-05-35

Moved By Councillor R. McDonald

Be it resolved that the CN in your Community Booklet be received as information.

CARRIED

9. CONFIDENTIAL ITEMS

2019-12-36

Moved By Deputy Mayor A. Rainey

Be it resolved that the Council of the Village of Marwayne move into a closed session under FOIP Section 24 (1) – Advice from Officials at 8:23 p.m. with all members in attendance.

FOIP Section 24 (1) - Advice from Officials - Bylaw Offence

3 | Page



Village of Marwayne Box 113, 210 2nd Ave N Marwayne, AB TOB 2X0

780-847-3962 P 780-847-3324 F marwayne@mcsnet.ca

marwayne.ca

2019-12-37

Moved By Councillor T. Lawrence

Be it resolved that the Council for the Village of Marwayne return to a regular session at 8:40 p.m. with all members in attendance.

CARRIED

10. NEXT MEETING

June 2020 Meeting Dates via Zoom Video Conferencing

2020-05-

Moved By Councillor R. McDonald

Be it resolved that the next regular scheduled Village of Marwayne Council Meetings be held at 7:00 p.m. on Monday June 8th and Monday June 22nd, 2020 via Zoom Video Conferencing.

CARRIED

11. ADJOURNMENT

Being that the May 25^{th} , 2020 Council Meeting agenda matters for the Village of Marwayne have concluded, the meeting adjourned at 8:40 p.m.

Cheryle Eikeland, Mayor

Shannon Harrower, CAO

Approved this 8th day of June 2020.

4 | Page

PUBLIC HEARING

Village of Marwayne Bylaw 578 – 20 and Bylaw 579 – 20



The Village of Marwayne has carried out a comprehensive review and update of the Village's Municipal Development Plan (MDP). The MDP is a statutory planning document that sets the long-term framework for land uses, growth, and development within a community, and helps guide Council decisions in the future. As a result of the proposed updates to the MDP, parts of the Land Use Bylaw (LUB) are also proposed to be updated to better align with the long-term community vision. Council will be now be proceeding with the formal adoption process for the LUB amendments through bylaw 578 – 20 and the MDP through Bylaw 579 – 20.

The Council meeting and public hearings will be held via **Zoom on Monday, June 22nd, 2020**, at 7:15PM and 7:30PM, respectfully. The public is able to join the meeting and make an oral submission (details below) or alternatively, they may make a written submission in writing to the Village by email to **cao.marwayne@mcsnet.ca** or by dropping a letter in the drop box located outside of the village administration office.

The bylaws can be viewed on **www.marwayne.ca** or by requesting a copy from the Village administration office by email at **cao.marwayne@mcsnet.ca** or by phone at 780-847-3962.



Public Hearing Details: Bylaw 578 – 20 and Bylaw 579 - 20

When: Monday, June 22nd, 2020 **Time:** 7:15 PM and 7:30 PM

Zoom URL:

https://us02web.zoom.us/j/83727020690?pwd=dmNxTDlzNGpwc0hXKzR6WHlycTM0dz09

Meeting ID: 837 2702 0690

Password: 418835

One tap mobile:

- +14388097799..83727020690#..1#.418835# Canada or
- +15873281099..83727020690#..1#.418835# Canada

Dial by your location:

+1 438 809 7799 **or** +1 587 328 1099 **or** +1 647 374 4685 **or** +1 647 558 0588 **or** +1 778 907 2071

Uune 22nd, 2020 Municipal Development Plan (MDP) and Land Use Bylaw (LUB... Page 8 of 91



FIELD LEVEL RISK ASSESSMENT FORM

DATE:		_/	May 25	LOCATION:	Marwaye
PROJE	CT:			COMPLETED BY	Maxware wilson.
Check o potentia to resum	l hazard	ds, asses	hat apply to this job. Alv ss the potential hazards,	vays stop and think before co control the hazards and devi	ompleting any work. Look around, identify se a plan to eliminate the hazards in order
Potential Hazard	Yes	No	Rate Hazard (High, Medium, Low)	Corrective Actions to control/eliminate	Notes
Personal Protective Equipment (PPE)	etow		complined with all proposed		Do you have steel toed boots? Protective eyewear? Hearing protection? A reflective vest? Gloves? Breathing apparatus? Is your PPE in good working order?
Road Conditions	1		10.0		To the Assessment
Vehicle Walk Around	, /		20 W		lo malenti
Heavy Equipment		19702	200		Please circle: bobcat / mower / grader / whipper snipper
Traffic		a k prov	Loriso prairiess		
Overhead Lines	n				7,30,70
Buried Cables/Pipelines	0.00	3			Sent our Francis
Excavations		1 2 1		, -	Have the underground utilities been marked? Have you contacted Alberta 1st Call? Has traffic been re-routed? Barricades installed?
Gases (including H2S)				-	not direct t
Terrain	V		Low		
Water		125			
Animals (dogs/cats/wildli fe)			respectively to a	· · · · · · · ·	tent. Apik sampinga.
Land Owners					
				7,87,9 10,500.03	

Page 9 of 91 **Public Works Report**

	upervisor Si	gnature	:		
				Supervisor Signature:	
E	mployee No	ame:	Wi150	Employe	ee Signature:
C	OMMENTS	:			
Other					
	6		*		complete the job? If so, please list permit #
Procedures Permits Requ	uired				Did you need to pull any permits to
Safe Work					Have you reviewed the MSDS sheets available to you?
Fit for Duty					it will take?
Working Alo	ne				Is 780-205-2993 saved in your cell phone? Have you told someone where you are working, what you are doing and how long
Working at Heights					
Communico	ition				2 \$
Ventilation					Is the switch on in the water treatment plant?
Lighting					
Access					Has your ladder been tied off? Is there potential for any slips/trips?
Hazardous Materials		1 4	1		
First Aid			No.		Nearest kit – Please circle: PW Shop / Admir Office / Vehicle

Public Works Report Page 10 of 91



FIELD LEVEL RISK ASSESSMENT FORM

DATE: May 19 LOCATION: May Wayne

Potential Hazard	Yes	No	Rate Hazard (High, Medium, Low)	Corrective Actions to control/eliminate	Notes
Personal Protective Equipment (PPE)				commonycuminate	Do you have steel toed boots? Protective eyewear? Hearing protection? A reflective vest? Gloves? Breathing apparatus? Is your PPE in good working order?
Road Conditions	V	= = =	200		CP ET PE GPR
Vehicle Walk Around	/	=	LOW		111 1111
Heavy Equipment	in y sil		PRODUCE I		Please circle: bobcat / mower / grader / whipper snipper
raffic	nelbič •	B: 070	drage of the	, "	
Overhead Lines	23150		ARABITO SSELL		
Buried Cables/Pipelines					
excavations	64 .c.				Have the underground utilities been marked? Have you contacted Alberta 1st Call? Has traffic been re-routed? Barricades installed?
Gases (including H2S)				= 6	
errain					2 T 2 SAXXA2 D
Vater				6	
.nimals dogs/cats/wildli e)	/		LOW	V odrá	Albertage Room and the
and Owners	1/		LOW		

Public Works Report Page 11 of 91

30				
	nployee Name: pervisor Signat			oyee Signature:
_				
C	OMMENTS:		•	
Other				
Permits Requi	rea			complete the job? If so, please list permit #
Procedures	rod			available to you? Did you need to pull any permits to
Fit for Duty Safe Work	/			Have you reviewed the MSDS sheets
				Have you told someone where you are working, what you are doing and how long it will take?
Heights Working Alon	e			Is 780-205-2993 saved in your cell phone?
Working at				
Communicat	ion			
Ventilation				Is the switch on in the water treatment plant?
Lighting				
Access				Has your ladder been tied off? Is there potential for any slips/trips?
Hazardous Materials		-1-		
First Aid				Nearest kit – Please circle: PW Shop / Admi Office / Vehicle

Public Works Report Page 12 of 91



FIELD LEVEL RISK ASSESSMENT FORM

DATE:	May 11	LOCATION:	marwaye
PROJECT:	Halk aroun	₫ COMPLETED BY:	wilso-
	ls, assess the potential hazards, con		oleting any work. Look around, identify a plan to eliminate the hazards in orde

Potential Hazard	Yes	No	Rate Hazard (High, Medium, Low)	Corrective Actions to control/eliminate	Notes
Personal Protective Equipment (PPE)	ar ver	o i iti	in the foreign state		Do you have steel toed boots? Protective eyewear? Hearing protection? A reflective vest? Gloves? Breathing apparatus? Is your PPE in good working order?
Road Conditions					i not a steam en s
Vehicle Walk Around		/	Low		Total
Heavy Equipment				,	Please circle: bobcat / mower / grader / whipper snipper
Traffic	112 117	40:11*		1	
Overhead Lines					
Buried Cables/Pipelines					10 10 to x x x
Excavations	da a	<u> </u>			Have the underground utilities been marked? Have you contacted Alberta 1st Call? Has traffic been re-routed? Barricades installed?
Gases (including H2S)		EI		9 2	
Terrain .			÷		3877
Water					X 1.
Animals (dogs/cats/wildli fe)			· · · submoil no	e di ani	
Land Owners				•	,

Public Works Report Page 13 of 91

First Aid				Nearest kit – Please circle: PW Shop / Admir
	i/	n fr		Office / Vehicle
Hazardous Materials				
Access				Has your ladder been tied off? Is there potential for any slips/trips?
Lighting				
Ventilation				Is the switch on in the water treatment plant?
Communication				
Working at Heights				
Working Alone				Is 780-205-2993 saved in your cell phone? Have you told someone where you are working, what you are doing and how long it will take?
Fit for Duty	ν			
Safe Work Procedures				Have you reviewed the MSDS sheets available to you?
Permits Required				Did you need to pull any permits to complete the job? If so, please list permit #
Other		-		
COMM	MENTS:			
		1		
Employ	vee Name	: Who to	Employ	ee Signature: <u>Wilson</u>
Superv	isor Signal	ure:	Supervi	sor Signature:

Public Works Report Page 14 of 91



FIELD LEVEL RISK ASSESSMENT FORM

potential h	the haz	zards tł	nat apply to this job. Alv	SLUMCOMPLETED BY:	marwayne Wilson
potential h	azards your w	zards tł	nat apply to this job. Alv		
Potential Hazard	Yes		potential fidealds,		mpleting any work. Look around, identify se a plan to eliminate the hazards in order
r oreninar mazara		No	Rate Hazard (High, Medium, Low)	Corrective Actions to control/eliminate	Notes
Personal Protective Equipment (PPE)	/		Low		Do you have steel toed boots? Protective eyewear? Hearing protection? A reflective vest? Gloves? Breathing apparatus? Is your PPE in good working order?
Road Conditions			LOW		in a section
Vehicle Walk Around					Eugenie (W
Heavy Equipment	· · · · · · · · · · · · · · · · · · ·	FeVI o			Please circle: bobcat / mower / grader / whipper snipper
Traffic			200	· .	100 3
Overhead Lines	V 15		may group, comp ²		* 1
Buried Cables/Pipelines					
Excavations			ne pli pli dei perco lo		Have the underground utilities been marked? Have you contacted Alberta 1st Call? Has traffic been re-routed? Barricades installed?
Gases (including H2S)			r .	8	
errain			8		20 to 50 km.
Water		V.			
Animals dogs/cats/wildli e)	/	7	Low		see a paget a substance
and Owners			,		

Public Works Report Page 15 of 91

				Date Received	Date Filed in OH&S Folder
			Jre:	Supervi	isor Signature:
	Employ	yee Name:	Wi150~	Employ	ree Signature:
	COM	ΛENTS:			
			V		
Other				,	
Permits Re	equired		-		Did you need to pull any permits to complete the job? If so, please list permit #
Safe Worl Procedur		/	LOW		Have you reviewed the MSDS sheets available to you?
Fit for Dut	ty				
Working /	Alone				Is 780-205-2993 saved in your cell phone? Have you told someone where you are working, what you are doing and how long it will take?
Working of Heights					
Commun					
Ventilatio	n				Is the switch on in the water treatment plant?
Lighting					
Access					Has your ladder been tied off? Is there potential for any slips/trips?
Hazardou Materials					
First Aid					Nearest kit - Please circle: PW Shop / Admir Office / Vehicle

Public Works Report Page 16 of 91



MAY 2020 PUBLIC WORKS FOREMAN REPORT

Task	Completed (Yes/No) & Date	Notes
Check & Grade Back Alleys	. Yes may	
Check & Glude buck Alleys	na!	
Playground Inspection, Rototilling and Add Sand		
Turn on Water in Welcome Triangle & Check for Leaks (Kill Weeds before 3 rd Week in May, Rototill, Check Hag and Timer)		
Culvert Inspections – Do any need repairs/replacement?	900d	
" Dipping" Water Wells (Pumping & Non Pumping)	good Ves	
Lagoon Inspection & Rotation	yes	
Visual Street Sign Inspections & HWY 897 Signs (Noted in Writing in your Book)	Yes all time Ves	
Water Trees (If Needed) at Agriplex and Downtown and Check Trees in back alleys/sidewalk overhang	900d	*
Mowing/Whipper Snipping/Garbage Cleanup (Ball Diamonds a priority/5 th Avenue Park for Soccer)		
Clean up Railway Avenue of any Winter Gravel	good ves 6-7 Max	
Sewer Flushing & Manhole Inspection/Clean	145 6-7 May	
Check Fire Extinguishers (1 Office, 3 Shop, Vehicles, 2 Water Treatment Plant, 1 Fire Hall, 1 Lift Station, 2 Well House & 1 Clinic)		
Check First Aid Kit for Sticker (Office, Shop, Vehicles and Water Treatment Plant)	yes good Yes good	

Submitted by:	Date: Jule /

Public Works Report Page 17 of 91



Regional Operator report

May 2020

Common information:

Operators continue with a general plan for pandemic as submitted to Win Tun of Alberta Environment.

We continue to reduce face to face operator interaction to daily minimums and have increased hand washing and use of sanitizer. We stay at least two meters apart and monitor AEP recommendations.

Alberta Environment is still requiring daily checks and testing at plants as per our code of practice and approvals.

Lead testing program is to begin in June. Some input has been received on the draft plan. Testing will likely begin soon.

New magnetic locator has been ordered.

Regional operator's laptop having a few issues. Still working on the problem.

Outstanding items:

Decommissioning work on wells and plants is ongoing.

Review Drinking water safety plans. Dewberry complete.

Review SOP's. Dewberry complete

Proceed with the lead management plan.

Marwayne:

Still need more information regarding requirements when decommissioning wells and using them for irrigation.

Data for May 2020 was electronically submitted on AEP site.

New pump for the West lift station is on hand. Will install as soon as time permits.


ACE has a leak on the line coming into the plant. A temporary feed is in place and now running on automatic. Still waiting for ACE to come up with the final plan.

Spring discharge at lagoon started May 13th. Samples taken on May 14. TSS a bit high but all good according to AEP.

Rotated flow in Anarobic ponds at the lagoon.

Will remove Swan analyzer and trade Dewberry for CL17 Hach analyzer they are currently using







#148, 2257 Premier Way Sherwood Park, AB T8H 2M8 tel: 780.496.9048 fax: 780.496.9049

Suite 202, 701 - 64 Avenue SE Calgary, AB T2H 2C3 tel: 403.592.6180 fax: 403.283.2647

#102, 11312 98 Avenue Grande Prairie, AB T8V 8H4 tel: 780.357.5500 fax: 780.357.5501

toll free: 888.722.2563 www.mems.ca File # 19-00604-00

May 27, 2020

Shannon Harrower Chief Administrative Officer Village of Marwayne P.O. Box 272 Marwayne, AB T0B 2X0

Dear Shannon Harrower;

RE: 2019 Groundwater Assessment – Former British American Oil Bulk Plant and Service Station (Outlet #28394), Marwayne, Alberta

INTRODUCTION

On behalf of ConocoPhillips Canada Resources Corp. (CPC), Millennium EMS Solutions Ltd (MEMS) completed a groundwater assessment at the former British American (BA) Oil Bulk Plant and Service Station property within Plan 3194 ET, Block 7, Lot 3 in the village of Marwayne, Alberta in October, 2019 (Figure 1, Appendix A).

RESULTS

Groundwater samples were collected from monitoring wells MW05-3A MW08-8A to MW08-12A, MW11-2D, MW11-3D and MW15-20A/D, as shown on Figure 1, on October 23 and 24, 2019. Samples were delivered to AGAT Laboratories in Calgary, AB on October 25, 2019. AGAT Laboratories is an independent laboratory accredited by the Standards Council of Canada (SCC), Canadian Association for Laboratory Accreditation (CALA) and SAI Global.

The Alberta Environment and Parks *Alberta Tier 2 Soil and Groundwater Remediation Guidelines* (Tier 2 guidelines; AEP, 2019) for coarse-grained soil and residential and commercial land use (depending on the well location), developed by Advisian (a Worley Group company), have been applied for the comparison with laboratory results.



ConocoPhillips Canada Resources Corp. Former BA Oil Bulk Plant (Outlet #28394) Village of Marwayne, AB May 27, 2020

The applied Tier 2 guidelines exclude the domestic use aquifer and freshwater aquatic life exposure pathways.

Laboratory results exhibited elevated concentrations of benzene and/or petroleum hydrocarbon fraction F1 relative to the applied Tier 2 guidelines at MW08-10A and MW08-9A. The remaining groundwater samples were below the applied Tier 2 guidelines. Data tables summarizing the results of the groundwater sample collected and submitted for laboratory analyses are provided in Appendix B. Original laboratory data reports are provided in Appendix C.

LIMITATIONS

Performance of a standardized environmental site assessment protocol is intended to reduce, but cannot eliminate, uncertainty regarding environmental conditions in connection with the property, given reasonable constraints of time and cost. No environmental site assessment can wholly eliminate uncertainty regarding the potential for environmental liability.

This monitoring report was conducted in accordance with the objectives and the scope of work prepared for this project. Services were limited to the client-approved cost proposal, using an assumed number of samples and activities. The observations, findings, conclusions and recommendations contained in this report apply only to the testing performed during the project and on information gained from the activities described in this report. Such information may change over time.

MEMS' work is predicated on the fact that all data contained in third party reports and information provided by others is accurate and reflective of site conditions. As per the scope of this assignment, MEMS has not sought to independently verify the data provided by others unless otherwise noted. MEMS does not accept responsibility for any deficiency, misstatements or inaccuracies contained in this report as a result of omissions or misinterpretations by others.

This report has been prepared for the sole and exclusive use of ConocoPhillips Canada Resources Corp., and the Village of Marwayne, who may rely on this report for specific application to this project site. Any other use, or any use of this report by any other party, is prohibited without the express written consent of ConocoPhillips Canada Resources Corp. and MEMS. MEMS accepts no responsibility for foreseeable or unforeseeable damages, or direct or indirect damages, if any, suffered by any third party as a result of decisions made or actions taken based on the unauthorized use of this report. If third parties choose to use this report in an unauthorized manner, such third parties are also choosing to indemnify MEMS and all of its officers, employees, agents, successors and assigns from any and all claims, damages, or liability of any kind (including but not limited to delay of project commencement or completion, reduction of property value,

Page 2 19-00604-00



and/or fear of, or actual, exposure to or release of toxic or hazardous substances) in regards to such use.

Third parties that wish to use this report will be required to return an executed copy of Millennium's Third-Party Reliance Agreement located in Appendix D.

CLOSURE

Should you have any questions, please contact either of the undersigned at 403.270.5012.

Yours truly,

Millennium EMS Solutions Ltd.

Prepared by:

Ben Pratt, B.A.Sc., B.A.I.E., E.I.T.

Contaminant Hydrogeologist

Reviewed by:

Scott Digel, Ph.D., P.Geol.

Senior Advisor, Client and Technical Services


Page 3 19-00604-00



ConocoPhillips Canada Resources Corp. Former BA Oil Bulk Plant (Outlet #28394) Village of Marwayne, AB May 27, 2020

APPENDIX A: FIGURES

19-00604-00





ConocoPhillips Canada Resources Corp. Former BA Oil Bulk Plant (Outlet #28394) Village of Marwayne, AB May 27, 2020

APPENDIX B: DATA TABLES

19-00604-00



AGENDA ITEM #6.1

Table B1. Well Completion Details and Groundwater Elevations

Well ID	Ground Elevation	Top of Casing Elevation	Stick up	Well Depth	Top of Completion	Bottom of Completion	Stratigraphy at Screen	Date	Hydraulic Conductivity	w	ater Lev	rels
	masl	masl	m	mbgs	mbgs	mbgs			m/s	mbtoc	mbgs	masl
								14-Nov-05		4.14	3.29	599.57
								6-Oct-06		4.75	3.90	598.96
								25-Jun-08		4.51	3.66	599.20
								4-May-09		5.29	4.44	598.42
								14-Sep-09		5.21	4.36	598.50
								10-May-10		5.39	4.54	598.32
								28-Oct-10		4.85	4.00	598.86
								1-Jun-11		4.83	3.98	598.88
								15-Sep-11		4.34	3.49	599.37
MW05-3A	602.86	603.71	0.85	-	1.90	3.96	Sandy Silt/Sand	11-Jul-12	1.10E-07	4.76	3.91	598.95
								7-Nov-12		4.93	4.08	598.78
								19-Nov-12		4.92	4.07	598.79
								22-Jul-13		4.58	3.73	599.13
								29-Oct-13		4.82	3.97	598.89
								5-Jun-14		5.14	4.29	598.57
								5-Oct-14		4.92	4.07	598.79
								4-Aug-15		4.83	3.98	598.88
								4-Oct-17		4.76	3.91	598.95
								29-Oct-18 22-Oct-19		4.95 4.77	4.10 3.92	598.76 598.94

Page B-1 19-00604-00



AGENDA ITEM #6.1

Table B1. Well Completion Details and Groundwater Elevations

Well ID	Ground Elevation	Top of Casing Elevation		Well Depth	Top of Completion	Bottom of Completion	Stratigraphy at Screen	Date	Hydraulic Conductivity	w	ater Lev	els
	masl	masl	m	mbgs	mbgs	mbgs			m/s	mbtoc	mbgs	masl
								24-Jun-08		4.55	3.55	599.12
								25-Jun-08		4.55	3.55	599.12
								10-Sep-08		4.75	3.75	598.92
								5-May-09		5.23	4.23	598.44
								14-Sep-09		5.13	4.13	598.54
								10-May-10		5.16	4.16	598.51
								28-Oct-10		4.66	3.66	599.01
								1-Jun-11		4.51	3.51	599.16
								15-Sep-11		4.33	3.33	599.34
MW08-8A	602.67	603.67	1.00	_	1.70	5.20	Silty Sand/Sand/Sand Silt	11-Jul-12	2.00E-05	4.70	3.70	598.97
WIWWOO-OA	002.07	003.07	1.00	-	1.70	5.20	Sifty Sand/Sand/Sand Sift	7-Nov-12	2.00E-03	4.90	3.90	598.77
								19-Nov-12		4.96	3.96	598.71
								22-Jul-13		5.55	4.55	598.12
								29-Oct-13		4.90	3.90	598.77
								5-Jun-14		4.90 3. 5.05 4. 4.86 3.	4.05	598.62
								5-Oct-14			3.86	598.81
								4-Aug-15		4.79	3.79	598.88
								4-Oct-17		4.71	3.71	598.96
								29-Oct-18		4.84	3.84	598.83
								22-Oct-19		4.68	3.68	598.99
								25-Jun-08		3.56	3.66	599.01
								11-Sep-08		3.66	3.76	598.91
								4-May-09		4.19	4.29	598.38
								15-Sep-09		4.09	4.19	598.48
								10-May-10		4.27	4.37	598.30
	1							28-Oct-10		3.76	3.86	598.81
	1							1-Jun-11		3.95	4.05	598.62
	1							15-Sep-11		3.39	3.49	599.18
MW08-9A	602.67	602.57	-0.10	-	2.10	5.50	Silty Sand	11-Jul-12	2.20E-04	3.67 3.82	3.77	598.90 598.75
	1						·	7-Nov-12 22-Jul-13		3.82	3.92	598.75
	1							22-Jul-13 29-Oct-13			3.82	599.11
								5-Jun-14		3.72 3.95 3.72 3.68 3.53	4.05	598.62
								5-Juli-14 5-Oct-14			3.82	598.85
	1							4-Aug-15			3.78	598.89
	1							4-Oct-17			3.63	599.04
	1							29-Oct-18		3.74	3.84	598.83
	1							22-Oct-19		3.63	3.73	598.94

Page B-2 19-00604-00



AGENDA ITEM #6.1

Table B1. Well Completion Details and Groundwater Elevations

Well ID	Ground Elevation	Top of Casing Elevation	Stick up	Well Depth	Top of Completion	Bottom of Completion	Stratigraphy at Screen	Date	Hydraulic Conductivity	W	ater Lev	rels
	masl	masl	m	mbgs	mbgs	mbgs			m/s	mbtoc	mbgs	masl
								25-Jun-08		3.64	3.74	598.95
								11-Sep-08		3.72	3.82	598.87
								4-May-09		4.26	4.36	598.33
								14-Sep-09		4.18	4.28	598.41
								10-May-10		4.33	4.43	598.26
								28-Oct-10		3.84	3.94	598.75
								1-Jun-11		4.01	4.11	598.58
								15-Sep-11		3.44	3.54	599.15
								11-Jul-12		3.70	3.80	598.89
MW08-10A	602.69	602.59	-0.10	-	2.10	5.50	Sand	7-Nov-12	1.10E-04	3.84	3.94	598.75
								19-Nov-12		3.84	3.94	598.75
								22-Jul-13		3.50	3.60	599.09
								29-Oct-13		3.73	3.83	598.86
								5-Jun-14		3.97	4.07	598.62
								5-Oct-14		3.74	3.84	598.85
								4-Aug-15		3.62	3.72	598.97
								4-Oct-17		3.57	3.67	599.02
								29-Oct-18		3.77	3.87	598.82
								22-Oct-19		3.66	3.76	598.93
								25-Jun-08		3.72	3.82	598.95
								11-Sep-08		3.82	3.92	598.85
								4-May-09		4.34	4.44	598.33
								14-Sep-09		4.27	4.37	598.40
								10-May-10		4.41	4.51	598.26
								28-Oct-10		3.98	4.08	598.69
								1-Jun-11		4.12	4.22	598.55
								15-Sep-11		3.59	3.69	599.08
3.671700 44 :							au. a . 1	11-Jul-12		3.85	3.95	598.82
MW08-11A	602.77	602.67	-0.10	-	1.70	5.20	Silty Sand	7-Nov-12	-	3.98	4.08	598.69
								19-Nov-12		3.98	4.08	598.69
								22-Jul-13		3.67	3.77	599.00
								29-Oct-13 5-Jun-14		3.87 4.09	3.97 4.19	598.80 598.58
								5-Jun-14 5-Oct-14		3.87	3.97	598.80
								5-Oct-14 4-Aug-15		3.86	3.97	598.80
								4-Aug-15 4-Oct-17		3.74	3.84	598.93
								29-Oct-18		3.92	4.02	598.75
	1							22-Oct-19		3.79	3.89	598.88

Page B-3 19-00604-00



AGENDA ITEM #6.1

Table B1. Well Completion Details and Groundwater Elevations

Well ID	Ground Elevation	Top of Casing Elevation	Stick up	Well Depth	Top of Completion	Bottom of Completion	Stratigraphy at Screen	Date	Hydraulic Conductivity	W	ater Lev	els
	masl	masl	m	mbgs	mbgs	mbgs			m/s	mbtoc	mbgs	masl
								26-Jun-08		3.05	3.15	599.35
								11-Sep-08		3.34	3.44	599.06
								4-May-09		4.01	4.11	598.39
								14-Sep-09		3.88	3.98	598.52
								10-May-10		4.09	4.19	598.31
								28-Oct-10		2.54	2.64	599.86
								1-Jun-11		2.93	3.03	599.47
								15-Sep-11		2.91	3.01	599.49
MW08-12A	602.50	602.40	-0.10		2.50	5.50	C'11 C = 1/C = 1/C = 1 C'11	11-Jul-12	2.20E-07	2.81	2.91	599.59
MW08-12A	602.50	602.40	-0.10	-	2.50	5.50	Sitly Sand/Sand/Sandy Silt	7-Nov-12	2.20E-07	3.12	3.22	599.28
								22-Jul-13		2.28	2.38	600.12
								29-Oct-13		2.29	2.39	600.11
								5-Jun-14		2.68	2.78	599.72
								5-Oct-14		3.01	3.11	599.39
								4-Aug-15		3.00	3.10	599.40
								4-Oct-17		3.02	3.12	599.38
								29-Oct-18		2.99	3.09	599.41
								22-Oct-19		3.00	3.10	599.40
								11-Sep-08		>4.10	>4.2	<598.60
								4-May-09		2.55	2.65	600.15
								14-Sep-09		3.20	3.30	599.50
								10-May-10		2.58	2.68	600.12
								28-Oct-10		2.99	3.09	599.71
								1-Jun-11		2.69	2.79	600.01
								15-Sep-11		2.82	2.92	599.88
								11-Jul-12		2.31	2.41	600.39
MW08-13A	602.80	602.70	-0.10	-	1.00	4.20	Silty Sand/Sandy Silt	7-Nov-12	-	3.10	3.20	599.60
			-				, , , , , , , , , , , , , , , , , , , ,	19-Nov-12		3.80	3.90	598.90
								22-Jul-13		2.64	2.74	600.06
								29-Oct-13		3.81	3.91	598.89
								5-Jun-14		2.56	2.66	600.14
								5-Oct-14		3.21	3.31	599.49 599.76
								4-Aug-15		2.94		
								4-Oct-17 29-Oct-18		3.10 2.91	3.20	599.60 599.79
								29-Oct-18 22-Oct-19		3.02	3.01	599.79

Page B-4 19-00604-00



AGENDA ITEM #6.1

Table B1. Well Completion Details and Groundwater Elevations

Well ID	Ground Elevation	Top of Casing Elevation	Stick up	Well Depth	Top of Completion	Bottom of Completion	Stratigraphy at Screen	Date	Hydraulic Conductivity	W	ater Lev	els
	masl	masl	m	mbgs	mbgs	mbgs			m/s	mbtoc	mbgs	masl
								11-Sep-08		3.67	3.77	598.99
								4-May-09			Frozen	
								14-Sep-09			Frozen	
								10-May-10		3.98	4.08	598.68
								8-Oct-10			Frozen	
								1-Jun-11			Frozen	
								15-Sep-11			Frozen	
								11-Jul-12		3.42	3.52	599.24
MW08-14A	602.76	602.66	-0.10		2.62	4.14	Cam day Cills	6-Nov-12		3.66	3.76	599.00
W1WU8-14A	602.76	602.66	-0.10	-	2.62	4.14	Sandy Silt	19-Nov-12	-	3.65	3.75	599.01
								22-Jul-13		3.24	3.34	599.42
								29-Oct-13		3.45	3.55	599.21
								5-Jun-14		3.55	3.65	599.11
								5-Oct-14		3.65	3.75	599.01
								4-Aug-15		3.58	3.68	599.08
								4-Oct-17		3.57	3.67	599.09
								29-Oct-18		3.68	3.78	598.98
								22-Oct-19		3.55	3.65	599.11
								11-Sep-08		3.66	3.76	598.85
								4-May-09		4.17	4.27	598.34
								14-Sep-09		4.07	4.17	598.44
								10-May-10		4.24	4.34	598.27
								28-Oct-10		3.71	3.81	598.80
								1-Jun-11		3.90	4.00	598.61
								15-Sep-11		3.36	3.46	599.15
								11-Jul-12		3.60	3.70	598.91
MW08-15A	602.61	602.51	-0.10	-	1.40	4.90	Sitly Sand/Sandy Silt	7-Nov-12	3.90E-07	3.74	3.84	598.77
								22-Jul-13		3.39	3.49	599.12
ļ								29-Oct-13		3.64	3.74	598.87
ļ								5-Jun-14		3.82	3.92	598.69
								5-Oct-14		3.69	3.79	598.82
ļ								4-Aug-15		3.66	3.76	598.85
ļ								4-Oct-17		3.52	3.62	598.99
								29-Oct-18 22-Oct-19		3.71	3.81	598.80 598.89

Page B-5 19-00604-00



AGENDA ITEM #6.1

Table B1. Well Completion Details and Groundwater Elevations

Well ID	Ground Elevation	Top of Casing Elevation		Well Depth	Top of Completion	Bottom of Completion	Stratigraphy at Screen	Date	Hydraulic Conductivity	W	ater Lev	els
	masl	masl	m	mbgs	mbgs	mbgs			m/s	mbtoc	mbgs	masl
								15-Sep-11		14.16	13.26	589.63
								11-Jul-12		13.63	12.73	590.16
								7-Nov-12		13.54	12.64	590.25
								19-Nov-12		13.39	12.49	590.40
								22-Jul-13		13.37	12.47	590.42
MW11-2D	602.89	603.79	0.90	_	11.58	13.72	Gravel/Sand	29-Oct-13	_	13.63	12.73	590.16
			****					5-Jun-14		13.27	12.37	590.52
								5-Oct-14		13.21	12.31	590.58
								4-Aug-15		13.25	12.35	590.54
								4-Oct-17		13.42	12.52	590.37
								29-Oct-18		13.31	12.41	590.48
								22-Oct-19		13.38	12.48	590.41
								15-Sep-11		5.11	4.31	598.64
								11-Jul-12		4.87	4.07	598.88
								7-Nov-12		5.23	4.43	598.52
								19-Nov-12		5.15	4.35	598.60
								22-Jul-13		4.65	3.85	599.10
MW11-3D	602.95	603.75	0.80	-	10.97	13.60	Shale/Sandstone	29-Oct-13	1.00E-06	4.97	4.17	598.78
								5-Jun-14		5.03	4.23	598.72
								5-Oct-14		4.85	4.05	598.90
								4-Aug-15		4.92	4.12	598.83
								4-Oct-17		4.88	4.08	598.87
								29-Oct-18		5.02	4.22	598.73
								22-Oct-19		5.01	4.21	598.74
1								15-Sep-11		14.26	13.31	589.40
								11-Jul-12		14.10	13.15	589.56
								6-Nov-12		14.09	13.14	589.57
								19-Nov-12		14.01	13.06	589.65
								22-Jul-13		14.11	13.16	589.55
MW11-8D	602.71	603.66	0.95	_	11.28	13.70	Gravel/Sand	29-Oct-13	_	14.02	13.07	589.64
111111111111111111111111111111111111111	002.71	005.00	0.70		11.20	10.70	Graverjound	5-Jun-14		14.09	13.14	589.57
1	1							5-Oct-14		14.07	13.12	589.59
1	1							4-Aug-15		14.10	13.15	589.56
1	1							4-Oct-17		14.31	13.36	589.35
1	1							29-Oct-18		14.10	13.15	589.56
								22-Oct-19		14.17	13.22	589.49

Page B-6 19-00604-00



AGENDA ITEM #6.1

Table B1. Well Completion Details and Groundwater Elevations

Well ID	Ground Elevation	Top of Casing Elevation	Stick up	Well Depth	Top of Completion	Bottom of Completion	Stratigraphy at Screen	Date	Hydraulic Conductivity	w	ater Lev	els
	masl	masl	m	mbgs	mbgs	mbgs			m/s	mbtoc	mbgs	masl
								4-Aug-15		3.73	3.83	599.26
MW15-20A	603.09	602.99	-0.10		3.20	6.86	Sand/Sandy Silty Clay/Sand w/Gravel/Sand Sitly Clay	4-Oct-17		3.60	3.70	599.39
WW 15-20A	603.09	602.99	-0.10	-	3.20	0.00	Sand/Sandy Siny Clay/Sand W/Gravei/Sand Siny Clay	29-Oct-18	-	3.77	3.87	599.22
								22-Oct-19		3.57	3.67	599.42
								4-Aug-15		12.18	12.38	590.69
MW15-20D	603.07	602.97	-0.20		11.73	14.02	Cond (Condoc Chala	4-Oct-17		12.12	12.32	590.75
IVIVV 15-20D	603.07	602.87	-0.20	-	11./3	14.02	Sand/Sandy Shale	29-Oct-18	-	12.30	12.50	590.57
								22-Oct-19		12.18	12.38	590.69

Notes:

(mbgs) - Meters Below Ground Surface (masl) - Meters Above Sea Level (mbtoc) - Meters Below Top of Casing

Page B-7 19-00604-00



ConocoPhillips Canada Resources Corp. Former BA Oil Bulk Plant (Outlet #28394) Village of Marwayne, AB May 27, 2020

Table B2. Groundwater Field Measured Parameters

				Field		
Well ID	Sampling Date	Hd	Electrical Conductivity	Temperature	Dissolved Oxygen	Oxidation Reduction Potential
			mS/cm	°C	mg/L	mV
MW05-3A	23-Oct-19	9.1	0.739	6.35	9.24	20.3
MW08-10A	23-Oct-19	6.21	0.937	6.85	5.62	-27.8
MW08-11A	24-Oct-19	5.42	1.53	8.66	8.85	51.6
MW08-12A	23-Oct-19	6.23	0.854	6.52	10.9	109.9
MW08-8A	23-Oct-19	6.1	0.917	6.48	3.09	160.3
MW08-9A	23-Oct-19	6.04	1.32	8.15	7.28	15.8
MW11-2D	24-Oct-19	7.6	1.708	5.36	7.72	26.8
MW11-3D	23-Oct-19	8.23	0.585	5.29	5.87	185.3
MW15-20A	24-Oct-19	6.45	0.95	7.28	5.02	63
MW15-20D	24-Oct-19	6.16	1.283	5.7	9.73	42.8

Page B-8 19-00604-00



ConocoPhillips Canada Resources Corp. Former BA Oil Bulk Plant (Outlet #28394) Village of Marwayne, AB May 27, 2020

Table B3. Groundwater Petroleum Hydrocarbon Results

Tuble Boi Glo	undwater Petroleur		Suits	Petroleur	n Hydroca	ırbons			
Land Use	Well ID	Sampling Date	Sample Type	Benzene	Toluene	Ethylbenzene	Xylenes Total	F1-BTEX	F2
				mg/L	mg/L	mg/L	mg/L	mg/L	mg/L
AB Tier	2 Guidelines	Residential		0.14	59	16	3.9	0.81	1.5
(Coars	se Soil, 2019)	Commercial		1.8	200	110	48	9.1	3.1
		14-Nov-05		< 0.0005	< 0.0005	< 0.0005	< 0.0005	< 0.1	< 0.05
		6-Oct-06		< 0.0005	0.0006	< 0.0005	0.002	< 0.1	< 0.05
		25-Jun-08		< 0.0005	< 0.0005	< 0.0005	< 0.0005	< 0.1	0.5
		1-Jun-11		< 0.0005	< 0.0005	< 0.0005	<0.0005	< 0.1	< 0.1
		15-Sep-11		< 0.0005	< 0.0005	< 0.0005	<0.0005	< 0.1	< 0.1
		11-Jul-12		< 0.0005	< 0.0005	< 0.0005	<0.0005	< 0.1	< 0.1
		19-Nov-12		< 0.0005	< 0.0005	< 0.0005	< 0.0005	< 0.1	< 0.1
	MW05-3A	22-Jul-13		< 0.0005	< 0.0005	< 0.0005	<0.0005	< 0.1	< 0.1
		29-Oct-13		< 0.0005	< 0.0005	< 0.0005	<0.0005	< 0.1	< 0.1
		5-Jun-14		< 0.0005	< 0.0005	< 0.0005	<0.0005	< 0.1	< 0.1
		5-Oct-14		< 0.0005	< 0.0005	< 0.0005	< 0.0005	< 0.1	< 0.1
		3 001 14	Duplicate	< 0.0005	< 0.0005	< 0.0005	< 0.0005	< 0.1	-
		6-Aug-15		< 0.0005	< 0.0003	< 0.0005	< 0.0005	< 0.1	< 0.1
		29-Oct-18		< 0.0005	< 0.0003	< 0.0005	< 0.0005	< 0.1	< 0.1
		23-Oct-19		< 0.0005	< 0.0003	< 0.0005	< 0.0005	< 0.1	< 0.1
Commercial		25-Jun-08		< 0.0005	< 0.0005	< 0.0005	0.0013	< 0.1	0.79
		28-Oct-10		< 0.0005	< 0.00075	< 0.0005	< 0.002	< 0.2	2.23
		20-001-10	Duplicate	< 0.0005	< 0.00075	< 0.0005	< 0.002	< 0.2	-
		1-Jun-11		0.171	0.0026	0.0066	0.073	< 0.1	0.6
		15-Sep-11		0.0022	< 0.0005	< 0.0005	< 0.0005	< 0.1	0.8
		11-Jul-12		0.0035	< 0.0005	< 0.0005	< 0.0005	< 0.1	0.1
		19-Nov-12		< 0.0005	< 0.0005	< 0.0005	< 0.0005	< 0.1	< 0.1
	MW08-8A	22-Jul-13		< 0.0005	< 0.0005	< 0.0005	< 0.0005	< 0.1	< 0.1
		29-Oct-13		< 0.0005	< 0.0005	< 0.0005	< 0.0005	< 0.1	< 0.1
				< 0.0005	< 0.0005	< 0.0005	< 0.0005	<0.1	<0.1
		5-Jun-14	Duplicate	< 0.0005	< 0.0005	< 0.0005	< 0.0005	<0.1	-
		5-Oct-14	1	< 0.0005	< 0.0005	<0.0005	< 0.0005	<0.1	< 0.1
		6-Aug-15		0.0008	< 0.0003	< 0.0005	< 0.0005	<0.1	0.2
		30-Oct-18		<0.0005	< 0.0003	< 0.0005	< 0.0005	<0.1	<0.1
		23-Oct-19		<0.0005	< 0.0003	< 0.0005	< 0.0005	<0.1	<0.1

Page B-9 19-00604-00



ConocoPhillips Canada Resources Corp. Former BA Oil Bulk Plant (Outlet #28394) Village of Marwayne, AB May 27, 2020

Table B3. Groundwater Petroleum Hydrocarbon Results

Tuble bo. Glo	undwater Petroleur		States	Petroleur	n Hydroca	ırbons			
Land Use	Well ID	Sampling Date	Sample Type	Benzene	Toluene	Ethylbenzene	Xylenes Total	F1-BTEX	F2
				mg/L	mg/L	mg/L	mg/L	mg/L	mg/L
	2 Guidelines	Residential		0.14	59	16	3.9	0.81	1.5
(Coars	se Soil, 2019)	Commercial		1.8	200	110	48	9.1	3.1
		11-Jul-12		1.58	0.0057	0.022	0.323	0.2	1.2
		19-Nov-12		1.12	0.0022	0.006	0.182	0.2	0.8
		22-Jul-13		2.41	0.008	0.015	0.274	2.3	1.0
		29-Oct-13		2.46	0.003	0.008	0.255	3	0.9
	MW11-2D	5-Jun-14		1.08	0.0044	0.0096	0.077	1.2	0.4
	WWW II ZD	5-Oct-14		0.6417	0.0023	0.0053	0.0285	0.6	0.7
		6-Aug-15		0.235	0.0013	0.0016	0.0091	0.6	0.9
		4-Oct-17		0.0047	< 0.0003	< 0.0005	0.0006	< 0.1	0.3
		29-Oct-18		0.0041	< 0.0003	< 0.0005	0.0007	< 0.1	0.1
		24-Oct-19		0.0064	< 0.0003	< 0.0005	0.0009	< 0.1	0.1
		15-Sep-11		< 0.0005	< 0.0005	< 0.0005	< 0.0005	< 0.1	< 0.1
		11-Jul-12		< 0.0005	< 0.0005	< 0.0005	< 0.0005	< 0.1	< 0.1
		19-Nov-12		< 0.0005	< 0.0005	< 0.0005	< 0.0005	< 0.1	< 0.1
		19-NOV-12	Duplicate	< 0.0005	< 0.0005	< 0.0005	< 0.0005	-	-
		22-Jul-13		< 0.0005	< 0.0005	< 0.0005	< 0.0005	< 0.1	<0.1
Commercial	MW11-3D	29-Oct-13		< 0.0005	< 0.0005	< 0.0005	< 0.0005	< 0.1	<0.1
Commerciai		5-Jun-14		< 0.0005	< 0.0005	< 0.0005	< 0.0005	< 0.1	< 0.1
		5-Oct-14		<0.0005	< 0.0005	< 0.0005	<0.0005	< 0.1	< 0.1
		6-Aug-15		< 0.0005	< 0.0003	< 0.0005	< 0.0005	< 0.1	< 0.1
		29-Oct-18		< 0.0005	< 0.0003	< 0.0005	< 0.0005	< 0.1	< 0.1
		23-Oct-19		<0.0005	< 0.0003	< 0.0005	< 0.0005	< 0.1	< 0.1
		19-Nov-12		0.606	0.0012	0.101	0.0593	< 0.1	3
		5-Jun-14		0.639	0.0044	0.245	0.15	0.9	< 0.1
	MW11-8D	5-Oct-14		0.267	0.0012	0.1049	0.0993	1.3	-
		6-Aug-15		0.299	< 0.0003	0.123	0.115	0.7	0.8
		30-Oct-18		0.0097	< 0.0003	0.0011	< 0.0005	0.2	<0.2
		6-Aug-15		< 0.0005	< 0.0003	< 0.0005	< 0.0005	< 0.1	< 0.1
		F O + 17		< 0.0005	< 0.0003	< 0.0005	< 0.0005	<0.1	<0.1
) MAIA = 20.4	5-Oct-17	Duplicate	< 0.0005	< 0.0003	< 0.0005	< 0.0005	<0.1	<0.1
	MW15-20A	20.6	•	< 0.0005	< 0.0003	< 0.0005	< 0.0005	<0.1	< 0.1
		29-Oct-18	Duplicate	< 0.0005	< 0.0003	<0.0005	< 0.0005	<0.1	< 0.1
		24-Oct-19	•	< 0.0005	< 0.0003	< 0.0005	< 0.0005	<0.1	< 0.1

Page B-10 19-00604-00



ConocoPhillips Canada Resources Corp. Former BA Oil Bulk Plant (Outlet #28394) Village of Marwayne, AB May 27, 2020

Table B3. Groundwater Petroleum Hydrocarbon Results

	andwater retroieun	, <u></u>		Petroleum Hydrocarbons					
Land Use	Well ID	Sampling Date	Sample Type	Benzene	Toluene	Ethylbenzene	Xylenes Total	F1-BTEX	F2
				mg/L	mg/L	mg/L	mg/L	mg/L	mg/L
AB Tier 2 Guidelines		Residential		0.14	59	16	3.9	0.81	1.5
(Coarse Soil, 2019)		Commercial		1.8	200	110	48	9.1	3.1
Commercial	MW15-20D	6-Aug-15		< 0.0005	< 0.0003	< 0.0005	< 0.0005	< 0.1	< 0.1
		5-Oct-17		<0.0005	< 0.0003	< 0.0005	< 0.0005	< 0.1	<0.1
		29-Oct-18		< 0.0005	< 0.0003	< 0.0005	< 0.0005	< 0.1	<0.1
		24-Oct-19		< 0.0005	< 0.0003	< 0.0005	< 0.0005	< 0.1	<0.1
			Duplicate	< 0.0005	< 0.0003	< 0.0005	< 0.0005	< 0.1	<0.1
Residential	MW08-9A	25-Jun-08		3.35	0.938	1.78	8.2	57	9.5
		11-Sep-08		0.708	0.162	0.676	2.05	14	12
		4-May-09		3.46	0.514	1.06	4.14	8.53	9.77
			Duplicate	3.3	0.477	1.01	3.76	12.9	-
		15-Sep-09		2.79	< 0.38	0.854	2.02	30.4	42.2
		30-Jun-10		3	0.447	0.977	3.17	11	4.49
		28-Jul-10		0.691	0.071	0.067	0.37	< 0.2	2.51
		28-Oct-10		1.17	0.0888	0.379	1.08	3.36	8.85
		1-Jun-11		2.95	1.31	0.7	2.49	7.3	2.7
		15-Sep-11		2.53	0.213	0.6	1.28	2.1	1.5
		11-Jul-12		1.65	0.0846	0.346	0.592	1.8	1.5
		7-Nov-12		0.44	0.0432	0.155	0.29	3.9	1.1
		22-Jul-13		0.567	0.0618	0.191	0.329	0.9	1.6
		29-Oct-13		0.563	0.0795	0.357	0.685	3.6	3
			Duplicate	0.544	0.0803	0.351	0.671	3.5	-
		5-Jun-14		0.822	0.127	0.415	0.71	3.2	1.7
		5-Oct-14		0.7685	0.1544	0.3676	0.8904	3.9	2.44
		6-Aug-15		1.04	0.136	0.66	1.05	3.9	2.4
		5-Oct-17		0.251	0.0564	0.196	0.304	1.7	1.0
		29-Oct-18		0.165	0.0497	0.498	0.786	3.8	1.5
		23-Oct-19		0.0713	0.0172	0.212	0.386	2.7	1.3

Page B-11 19-00604-00



ConocoPhillips Canada Resources Corp. Former BA Oil Bulk Plant (Outlet #28394) Village of Marwayne, AB May 27, 2020

Table B3. Groundwater Petroleum Hydrocarbon Results

	undwater i etroleun			Petroleur	n Hydroca	ırbons			
Land Use	Well ID	Sampling Date	Sample Type	Benzene	Toluene	Ethylbenzene	Xylenes Total	F1-BTEX	F2
				mg/L	mg/L	mg/L	mg/L	mg/L	mg/L
	2 Guidelines	Residential		0.14	59	16	3.9	0.81	1.5
(Coars	se Soil, 2019)	Commercial		1.8	200	110	48	9.1	3.1
		25-Jun-08		5	2.42	0.569	2.23	6.7	2.3
		11-Sep-08		2.05	0.739	0.4	1.64	4.2	2.7
		4-May-09		11.5	7.5	1.25	4.3	12.2	10.1
		15-Sep-09		8.36	6.99	1.18	4.77	2.53	7.57
		30-Jun-10		8.63	3.78	1.09	3.63	<10	1.78
		28-Jul-10		3.42	3.02	0.544	2.94	<0.2	0.92
		28-Oct-10		2.88	1.44	0.368	1.41	<0.2	1.82
	MW08-10A	1-Jun-11		7.62	10.7	1.42	8.12	4.8	2.9
		15-Sep-11		3.44	3.32	0.76	3.75	3.4	1.3
		11-Jul-12		3.39	2.83	0.778	3.46	1.7	1.5
		19-Nov-12		2.1	1.37	0.915	2.62	< 0.1	1.7
		22-Jul-13		1.66	1.96	1.19	4.91	0.9	1.3
		29-Oct-13		1.46	1.34	0.988	3.29	1.8	1.2
		5-Jun-14		0.737	0.482	0.62	1.56	1.8	0.5
Residential				0.7256	0.6056	0.4164	1.1111	1.5	1.06
		5-Oct-14	Duplicate	0.6931	0.6387	0.6527	1.7354	3	-
		6-Aug-15	-	3.08	4.24	1.43	6.18	0.2	1.9
		5-Oct-17		1.51	1.85	0.763	3.01	2.6	1.3
		29-Oct-18		0.616	1.53	0.715	2.92	4.3	0.7
		23-Oct-19		0.249	0.381	0.497	1.71	2.1	0.9
		25-Jun-08		0.164	0.00435	0.00319	0.00125	0.4	0.11
		11-Sep-08		0.0291	< 0.00075	0.0013	0.0032	0.1	<0.2
		4-May-09		0.0858	0.00357	0.00128	0.00205	0.37	0.057
) H100 11 1	,		0.101	< 0.0075	0.00731	0.0049	0.23	<0.2
	MW08-11A	15-Sep-09	Duplicate	0.0941	< 0.0075	0.00688	0.0045	0.22	-
		30-Jun-10	•	1.01	0.0146	0.042	0.0255	<0.2	<0.2
		28-Jul-10		0.4	< 0.38	< 0.25	<1	0.23	<0.2
		28-Oct-10		0.643	0.0526	0.0909	0.123	<0.2	<0.2

Page B-12 19-00604-00



ConocoPhillips Canada Resources Corp. Former BA Oil Bulk Plant (Outlet #28394) Village of Marwayne, AB May 27, 2020

Table B3. Groundwater Petroleum Hydrocarbon Results

	undwater Fetroleur			Petroleur	m Hydroca	ırbons			
Land Use	Well ID	Sampling Date	Sample Type	Benzene	Toluene	Ethylbenzene	Xylenes Total	F1-BTEX	F2
				mg/L	mg/L	mg/L	mg/L	mg/L	mg/L
	2 Guidelines	Residential		0.14	59	16	3.9	0.81	1.5
(Coars	se Soil, 2019)	Commercial		1.8	200	110	48	9.1	3.1
		1-Jun-11		0.714	0.0326	0.0841	0.0687	0.1	0.1
		15-Sep-11		2.3	0.583	0.266	0.81	0.4	0.4
		•	Duplicate	2.57	0.662	0.336	0.963	-	-
		11-Jul-12		3.76	0.0287	0.408	0.27	1	0.4
		19-Nov-12		1.09	0.0282	0.206	0.126	<0.1	0.3
		22-Jul-13		0.292	0.0162	0.0809	0.0458	0.5	0.2
	MW08-11A		Duplicate	0.263	0.0166	0.088	0.0451	0.6	-
		29-Oct-13		0.0916	0.0062	0.0556	0.0297	0.6	0.2
		5-Oct-14		0.0589	0.002	0.016	0.0055	0.5	0.12
		6-Aug-15		2.58	0.0786	0.54	1.19	0.8	0.6
		5-Oct-17		5.14	0.292	0.973	2.89	3.5	0.9
		29-Oct-18		0.101	0.0165	0.0824	0.031	0.4	0.1
		24-Oct-19		0.0936	0.0084	0.0305	0.0115	0.2	< 0.1
		26-Jun-08		<0.0005	< 0.0005	<0.0005	<0.0005	<0.1	<0.05
		11-Sep-08		0.0005	<0.00075	<0.0005	<0.002	<0.1	<0.2
Residential		4-May-09		<0.0005	< 0.0005	<0.0005	<0.0005	<0.1	<0.2
		15-Sep-09		< 0.0005	< 0.0075	<0.0005	<0.002	<0.2	<0.2
		28-Oct-10		< 0.0005	<0.00075	<0.0005	<0.002	<0.2	<0.2
		1-Jun-11		< 0.0005	< 0.0005	<0.0005	<0.0005	<0.1	<0.1
		15-Sep-11		<0.0005	< 0.0005	<0.0005	<0.0005	<0.1	<0.1
		11-Jul-12		<0.0005	< 0.0005	<0.0005	<0.0005	<0.1	<0.1
	MW08-12A	,	Duplicate	<0.0005	< 0.0005	<0.0005	<0.0005	-	-
		7-Nov-12		<0.0005	< 0.0005	<0.0005	<0.0005	<0.1	<0.1
		22-Jul-13		<0.0005	< 0.0005	<0.0005	<0.0005	<0.1	< 0.1
		29-Oct-13		<0.0005	< 0.0005	< 0.0005	< 0.0005	< 0.1	< 0.1
		5-Jun-14		<0.0005	< 0.0005	< 0.0005	< 0.0005	< 0.1	< 0.1
		5-Oct-14		<0.0005	< 0.0005	< 0.0005	< 0.0005	< 0.1	< 0.1
		6-Aug-15		< 0.0005	< 0.0003	<0.0005	<0.0005	< 0.1	< 0.1
		5-Oct-17		< 0.0005	< 0.0003	< 0.0005	< 0.0005	< 0.1	< 0.1
		29-Oct-18		< 0.0005	< 0.0003	< 0.0005	< 0.0005	< 0.1	< 0.1
		23-Oct-19		< 0.0005	< 0.0003	< 0.0005	< 0.0005	< 0.1	< 0.1

Shaded values exceed applicable Tier 2 guidelines

Page B-13 19-00604-00



ConocoPhillips Canada Resources Corp. Former BA Oil Bulk Plant (Outlet #28394) Village of Marwayne, AB May 27, 2020

APPENDIX C: ORIGINAL LABORATORY REPORT

19-00604-00



CLIENT NAME: CONOCOPHILLIPS CANADA RES. CORP. 401 -9 AVE SW CALGARY, AB T2P3C5

(403) 233-4000

ATTENTION TO: Ben Pratt

PROJECT: 19-00604 / Village of Marwayne

AGAT WORK ORDER: 19C535960

TRACE ORGANICS REVIEWED BY: Elena Gorobets, Report Writer

DATE REPORTED: Oct 30, 0219

PAGES (INCLUDING COVER): 20

VERSION*: 1

Should you require any information regarding this analysis please contact your client services representative at (403) 735-2005

*NOTES

All samples will be disposed of within 30 days following analysis. Please contact the lab if you require additional sample storage time.

AGAT Laboratories (V1)

Page 1 of 20

Member of: Association of Professional Engineers and Geoscientists of Alberta (APEGA)

Western Enviro-Agricultural Laboratory Association (WEALA) Environmental Services Association of Alberta (ESAA)

AGAT Laboratories is accredited to ISO/IEC 17025 by the Canadian Association for Laboratory Accreditation Inc. (CALA) and/or Standards Council of Canada (SCC) for specific tests listed on the scope of accreditation. AGAT Laboratories (Mississauga) is also accredited by the Canadian Association for Laboratory Accreditation Inc. (CALA) for specific drinking water tests. Accreditations are location and parameter specific. A complete listing of parameters for each location is available from www.cala.ca and/or www.scc.ca. The tests in this report may not necessarily be included in the scope of accreditation. Measurement Uncertainty is not taken into consideration when stating conformity with a specified requirement. conformity with a specified requirement.

Results relate only to the items tested. Results apply to samples as received.

All reportable information as specified by ISO 17025:2017 is available from AGAT Laboratories upon request



Certificate of Analysis

AGAT WORK ORDER: 19C535960

PROJECT: 19-00604 / Village of Marwayne

ATTENTION TO: Ben Pratt

SAMPLED BY:

2910 12TH STREET NE CALGARY, ALBERTA CANADA T2E 7P7 TEL (403)735-2005 FAX (403)735-2771 http://www.agatlabs.com

CPC - Petroleum Hydrocarbons (BTEXS/F1) in Water

DATE RECEIVED: 2019-10-25					DATE REPORTED: 0219-10-30
	•	SAMPLE DES	CRIPTION:	Trip Blank	
		SAM	PLE TYPE:	Water	
		DATE	SAMPLED:		
Parameter	Unit	G/S	RDL	654220	
Benzene	mg/L	0.005	0.0005	<0.0005	
Toluene	mg/L	0.024	0.0003	< 0.0003	
Ethylbenzene	mg/L	0.0016	0.0005	< 0.0005	
Xylenes	mg/L	0.02	0.0005	< 0.0005	
Styrene	mg/L	0.072	0.0005	< 0.0005	
C6 - C10 (F1)	mg/L		0.1	<0.1	
C6 - C10 (F1 minus BTEX)	mg/L	2.2	0.1	<0.1	
Surrogate	Unit	Acceptab	le Limits		
Toluene-d8 (BTEX)	%	50-1	150	96	

Comments: 654220

SAMPLING SITE:

RDL - Reported Detection Limit; G / S - Guideline / Standard: Refers to Alberta Tier 1 - Residential/ Parkland - Fine

Guideline values are for general reference only. The guidelines provided may or may not be relevant for the intended use. Refer directly to the applicable standard for regulatory interpretation.

The F1 (C6 - C10) fraction is determined by integrating the FID chromatogram from the beginning of the nC6 peak to the apex of the last nC10 peak.

The C6 - C10 fraction is calculated from the FID toluene response factor.

Quality control for the calibration follows the guidelines set out in the CCME Contaminated Sites Method for Soils.

C6 - C10 (F1 minus BTEX) is a calculated parameter. The calculated value is F1 minus BTEX. The calculated parameter is non-accredited. The parameters that are components of the calculation are

Xylenes is a calculated parameter. The calculated value is the sum of m&p-Xylenes + o-Xylene. The calculated parameter is non-accredited. The parameters that are components of the calculation are accredited.

Extraction and holding times were met for this sample.

Analysis performed at AGAT Calgary (unless marked by *)

Certified By:

Elena Gorobets

AGAT CERTIFICATE OF ANALYSIS (V1)

Page 2 of 20

AGENDA ITEM #6.1



mg/L

mg/L

mg/L

0.02

0.072

0.0005

0.0005

0.1

CLIENT NAME: CONOCOPHILLIPS CANADA RES. CORP.

SAMPLING SITE:

Xylenes

Styrene

C6 - C10 (F1)

Certificate of Analysis

AGAT WORK ORDER: 19C535960

PROJECT: 19-00604 / Village of Marwayne

< 0.0005

< 0.0005

<0.1

SAMPLED BY:

ATTENTION TO: Ben Pratt

< 0.0005

< 0.0005

< 0.1

MW08-9A

Water

09:45

654214

0.0713

0.0172

0.212

0.386

< 0.0005

3.4

MW08-10A

Water

2019-10-23

10:50

654215

0.249

0.381•

0.497

1.71

<0.0005

4.9

< 0.0005

< 0.0005

< 0.1

2910 12TH STREET NE CALGARY, ALBERTA CANADA T2E 7P7 TEL (403)735-2005 FAX (403)735-2771 http://www.agatlabs.com

MW08-11A

Water

2019-10-24

11:29

654216

0.0936

0.0084

0.0305

0.0115

< 0.0005

0.3

CPC - Petroleum Hydrocarbons (BTEXS/F1-F2) in Water **DATE RECEIVED: 2019-10-25 DATE REPORTED: 0219-10-30** SAMPLE DESCRIPTION: MW11-2D MW05-3A MW11-3D MW08-8A MW15-20A SAMPLE TYPE: Water Water Water Water Water DATE SAMPLED: 2019-10-24 2019-10-23 2019-10-23 2019-10-23 2019-10-24 2019-10-23 15:15 16:00 15:50 14:54 12:30 Parameter Unit G/S RDL 654207 654210 654211 654212 654213 Benzene mg/L 0.005 0.0005 0.0064 < 0.0005 < 0.0005 < 0.0005 < 0.0005 Toluene 0.024 0.0003 < 0.0003 < 0.0003 < 0.0003 < 0.0003 < 0.0003 mg/L Ethylbenzene mg/L 0.0016 0.0005 < 0.0005 < 0.0005 < 0.0005 <0.0005 < 0.0005

0.0009

< 0.0005

< 0.1

C6 - C10 (F1 minus BTEX)	mg/L	2.2	0.1	<0.1	<0.1	<0.1	<0.1	<0.1	2.7	2.1	0.2
C10 - C16 (F2)	mg/L	1.1	0.1	0.1	<0.1	<0.1	<0.1	<0.1	1.3•	0.9	<0.1
Surrogate	Unit	Acceptab	ole Limits								
Toluene-d8 (BTEX)	%	50-	150	99	97	97	99	99	104	105	101
o-Terphenyl (F2)	%	50-	150	100	100	100	101	100	100	101	100
		SAMPLE DES	CRIPTION:	MW08-12A	MW15-20D	Dup-2					
		SAM	PLE TYPE:	Water	Water	Water					
		DATE	SAMPLED:	2019-10-23 10:05	2019-10-24 12:13	2019-10-24					
Parameter	Unit	G/S	RDL	654217	654218	654219					
Benzene	mg/L	0.005	0.0005	<0.0005	<0.0005	<0.0005					
Toluene	mg/L	0.024	0.0003	< 0.0003	< 0.0003	< 0.0003					
Ethylbenzene	mg/L	0.0016	0.0005	< 0.0005	< 0.0005	< 0.0005					
Xylenes	mg/L	0.02	0.0005	< 0.0005	< 0.0005	< 0.0005					
Styrene	mg/L	0.072	0.0005	< 0.0005	< 0.0005	< 0.0005					
C6 - C10 (F1)	mg/L		0.1	<0.1	<0.1	<0.1					
C6 - C10 (F1 minus BTEX)	mg/L	2.2	0.1	<0.1	<0.1	<0.1					
C10 - C16 (F2)	mg/L	1.1	0.1	<0.1	<0.1	<0.1					
Surrogate	Unit	Acceptab	ole Limits								
Toluene-d8 (BTEX)	%	50-	150	97	97	98					
o-Terphenyl (F2)	%	50-	150	101	100	100					

< 0.0005

< 0.0005

< 0.1

Certified By:



AGAT CERTIFICATE OF ANALYSIS (V1)

Page 3 of 20

AGENDA ITEM #6.1

Certificate of Analysis

AGAT WORK ORDER: 19C535960

PROJECT: 19-00604 / Village of Marwayne

CLIENT NAME: CONOCOPHILLIPS CANADA RES. CORP. **ATTENTION TO: Ben Pratt** SAMPLING SITE:

SAMPLED BY:

CPC - Petroleum Hydrocarbons (BTEXS/F1-F2) in Water

DATE RECEIVED: 2019-10-25 DATE REPORTED: 0219-10-30

RDL - Reported Detection Limit; G / S - Guideline / Standard: Refers to Alberta Tier 1 - Residential/ Parkland - Fine Comments:

Guideline values are for general reference only. The guidelines provided may or may not be relevant for the intended use. Refer directly to the applicable standard for regulatory interpretation.

•Based on your analytical results; further analytical to characterize biogenic contributions may support more complete site information

654207-654219 The F1 (C6 - C10) fraction is determined by integrating the FID chromatogram from the beginning of the nC6 peak to the apex of the last nC10 peak.

The C6 - C10 fraction is calculated from the FID toluene response factor.

The F2 (C10 - C16) fraction is determined by integrating the FID chromatogram from the apex of the nC10 peak to the apex of the nC16 peak.

The F2 (C10 - C16) fraction is calculated using the average response factor for nC10, nC16, and nC34.

Quality control for the calibration follows the guidelines set out in the CCME Contaminated Sites Method for Soils.

C6 -C10 (F1 minus BTEX) is a calculated parameter. The calculated value is F1 minus BTEX. The calculated parameter is non-accredited. The parameters that are components of the calculation are

C>10 - C16 (F2- Napthalene) is a calculated parameter. The calculated value is F2 - Napthalene (if requested).

Xylenes is a calculated parameter. The calculated value is the sum of m&p-Xylenes + o-Xylene. The calculated parameter is non-accredited. The parameters that are components of the calculation are

Extraction and holding times were met for this sample.

Analysis performed at AGAT Calgary (unless marked by *)

Certified Bv:

AGENDA ITEM #6.1

2910 12TH STREET NE

http://www.agatlabs.com

CALGARY, ALBERTA

CANADA T2E 7P7

TEL (403)735-2005 FAX (403)735-2771



2910 12TH STREET NE CALGARY, ALBERTA CANADA T2E 7P7 TEL (403)735-2005 FAX (403)735-2771 http://www.agatlabs.com

Quality Assurance

CLIENT NAME: CONOCOPHILLIPS CANADA RES. CORP. AGAT WORK ORDER: 19C535960

PROJECT: 19-00604 / Village of Marwayne ATTENTION TO: Ben Pratt

SAMPLING SITE: SAMPLED BY:

							-								
			Trac	ce Orç	gani	cs Ar	alys	is							
RPT Date: Oct 30, 0219		REFERE	NCE MA	TERIAL	METHOD	BLANK	SPIKE	MAT	MATRIX SPIKE						
PARAMETER	Batch	Sample	Dup #1	Dup #2	RPD	Method Blank	Measured		ptable nits	Recovery	1 100	ptable nits	Recovery	1 :	ptable nits
		ld					Value	Lower	Lower Upper			Upper		Lower	Upper
CPC - Petroleum Hydrocarbor	ns (BTEXS/F1	-F2) in Wa	ater												
Benzene	3912	646988	< 0.0005	< 0.0005	NA	< 0.0005	114%	80%	120%	116%	80%	120%	116%	70%	130%
Toluene	3912	646988	< 0.0003	< 0.0003	NA	< 0.0003	109%	80%	120%	103%	80%	120%	102%	70%	130%
Ethylbenzene	3912	646988	< 0.0005	< 0.0005	NA	< 0.0005	95%	80%	120%	90%	80%	120%	89%	70%	130%
Xylenes	3912	646988	< 0.0005	< 0.0005	NA	< 0.0005	98%	80%	120%	88%	80%	120%	87%	70%	130%
Styrene	3912	646988	<0.0005	<0.0005	NA	< 0.0005	81%	80%	120%	82%	80%	120%	80%	70%	130%
C6 - C10 (F1)	3912	646988	<0.1	<0.1	NA	< 0.1	97%	80%	120%	115%	80%	120%	101%	70%	130%
C10 - C16 (F2)	126	654217	<0.1	<0.1	NA	< 0.1	97%	80%	120%	82%	80%	120%	100%	70%	130%

Comments: If the RPD value is NA, the results of the duplicates are under 5X the RDL and will not be calculated. The sample spikes and dups are not from the same sample ID.

Certified By:

Elena

Gorobers

AGAT QUALITY ASSURANCE REPORT (V1)

Page 5 of 20

AGAT Laboratories is accredited to ISO/IEC 17025 by the Canadian Association for Laboratory Accreditation Inc. (CALA) and/or Standards Council of Canada (SCC) for specific tests listed on the scope of accreditation. AGAT Laboratories (Mississauga) is also accredited by the Canadian Association for Laboratory Accreditation inc. (CALA) for specific drinking water tests. Accreditations are location and parameter specific. A complete listing of parameters for each location is available from www.cala.ca and/or www.scc.ca. The tests in this report may not necessarily be included in the scope of accreditation. RPDs calculated using raw data. The RPD may not be reflective of duplicate values shown, due to rounding of final results.



2910 12TH STREET NE CALGARY, ALBERTA CANADA T2E 7P7 TEL (403)735-2005 FAX (403)735-2771 http://www.agatlabs.com

Method Summary

CLIENT NAME: CONOCOPHILLIPS CANADA RES. CORP.

PROJECT: 19-00604 / Village of Marwayne

ATTENTION TO: Ben Pratt

SAMPLING SITE: SAMPLED BY:

OAMI LING OITE.		OAM LLD DT.										
PARAMETER	AGAT S.O.P	LITERATURE REFERENCE	ANALYTICAL TECHNIQUE									
Trace Organics Analysis												
Benzene	TO 0540	EPA SW-846 5021 & 8260	GC/MS									
Toluene	TO 0540	EPA SW-846 5021 & 8260	GC/MS									
Ethylbenzene	TO 0540	EPA SW-846 5021 & 8260	GC/MS									
Xylenes	TO 0540	EPA SW-846 5021 & 8260	GC/MS									
Styrene	TO 0540	EPA SW-846 5021 & 8260	GC/MS									
C6 - C10 (F1)	TO 0540	CCME Tier 1 Method	GC/FID									
C6 - C10 (F1 minus BTEX)	TO 0540	CCME Tier 1 Method	GC/FID									
Toluene-d8 (BTEX)	TO-0543	EPA SW-846 5021 & 8260	GC/MS									
C10 - C16 (F2)	TO 0511	CCME Tier 1 Method	GC/FID									
o-Terphenyl (F2)	TO 0511	CCME Tier 1 Method	GC/FID									

AGAT METHOD SUMMARY (V1)

Page 6 of 20



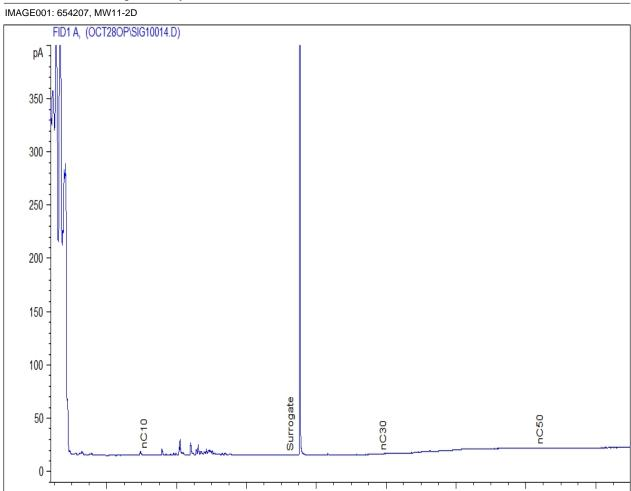
Chromatogram Image

CLIENT NAME: CONOCOPHILLIPS CANADA RES. CORP.

AGAT WORK ORDER: 19C535960

PROJECT: 19-00604 / Village of Marwayne

f Marwayne ATTENTION TO: Ben Pratt



AGAT Graphic Report

Page 7 of 20



Chromatogram Image

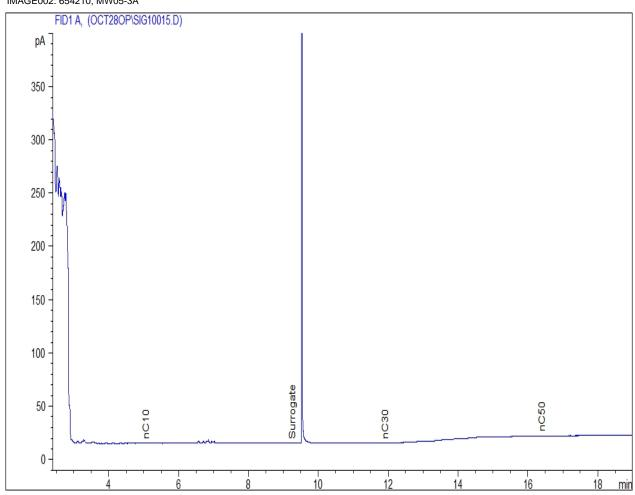
CLIENT NAME: CONOCOPHILLIPS CANADA RES. CORP.

AGAT WORK ORDER: 19C535960

PROJECT: 19-00604 / Village of Marwayne

ATTENTION TO: Ben Pratt

IMAGE002: 654210, MW05-3A



AGAT Graphic Report

Page 8 of 20



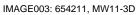
Chromatogram Image

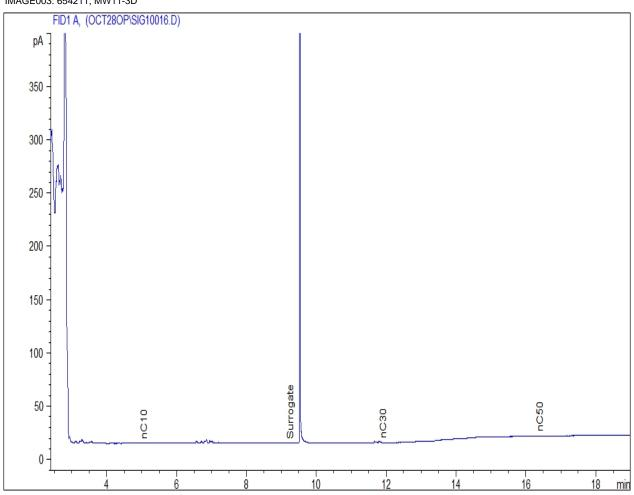
CLIENT NAME: CONOCOPHILLIPS CANADA RES. CORP.

AGAT WORK ORDER: 19C535960

PROJECT: 19-00604 / Village of Marwayne

ATTENTION TO: Ben Pratt





AGAT Graphic Report

Page 9 of 20



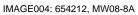
Chromatogram Image

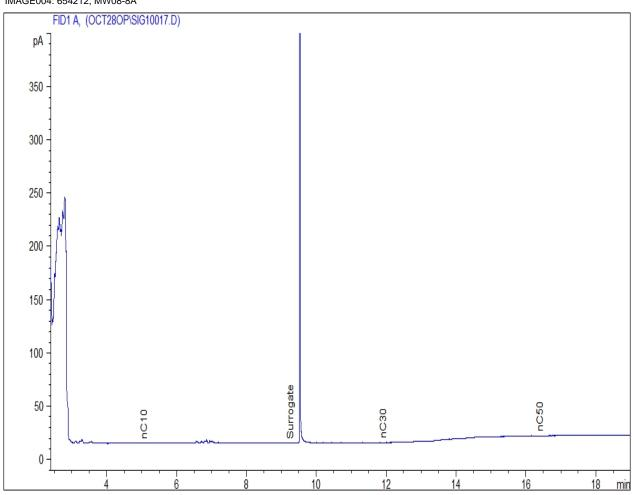
CLIENT NAME: CONOCOPHILLIPS CANADA RES. CORP.

AGAT WORK ORDER: 19C535960

PROJECT: 19-00604 / Village of Marwayne

ATTENTION TO: Ben Pratt





AGAT Graphic Report

Page 10 of 20



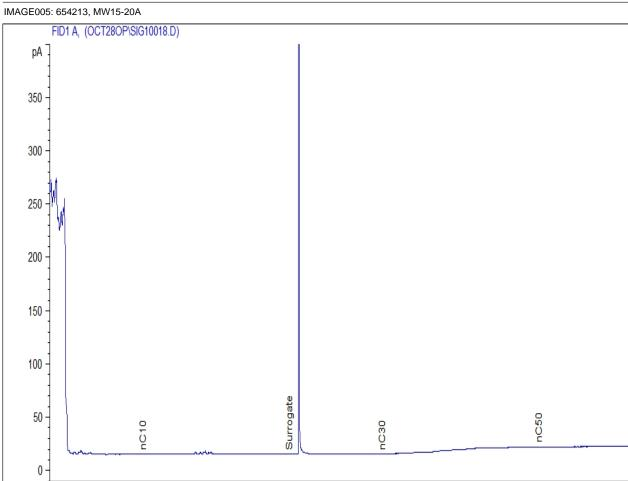
Chromatogram Image

CLIENT NAME: CONOCOPHILLIPS CANADA RES. CORP.

AGAT WORK ORDER: 19C535960

PROJECT: 19-00604 / Village of Marwayne

wayne ATTENTION TO: Ben Pratt



AGAT Graphic Report

Page 11 of 20



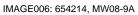
Chromatogram Image

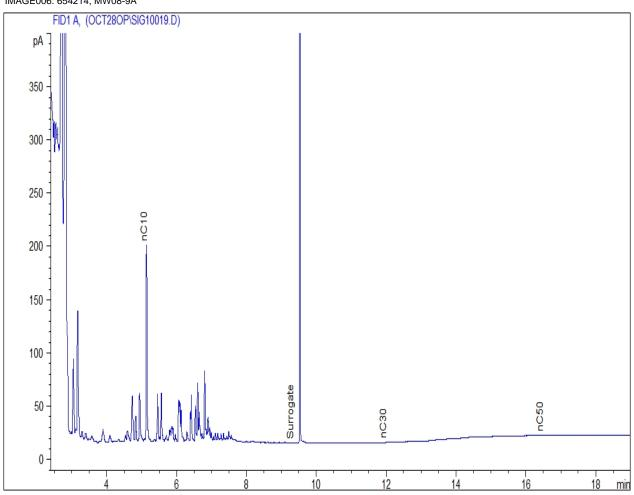
CLIENT NAME: CONOCOPHILLIPS CANADA RES. CORP.

AGAT WORK ORDER: 19C535960

PROJECT: 19-00604 / Village of Marwayne

ATTENTION TO: Ben Pratt





AGAT Graphic Report

Page 12 of 20



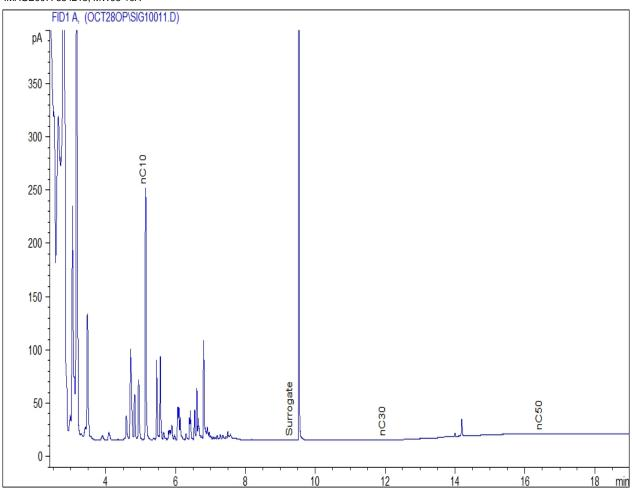
Chromatogram Image

CLIENT NAME: CONOCOPHILLIPS CANADA RES. CORP.

AGAT WORK ORDER: 19C535960

PROJECT: 19-00604 / Village of Marwayne ATTENTION TO: Ben Pratt

IMAGE007: 654215, MW08-10A



AGAT Graphic Report

Page 13 of 20



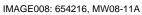
Chromatogram Image

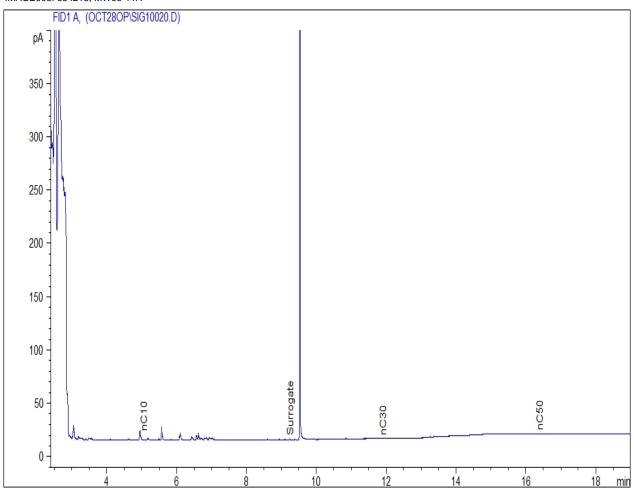
CLIENT NAME: CONOCOPHILLIPS CANADA RES. CORP.

AGAT WORK ORDER: 19C535960

PROJECT: 19-00604 / Village of Marwayne

ATTENTION TO: Ben Pratt





AGAT Graphic Report

Page 14 of 20



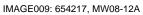
Chromatogram Image

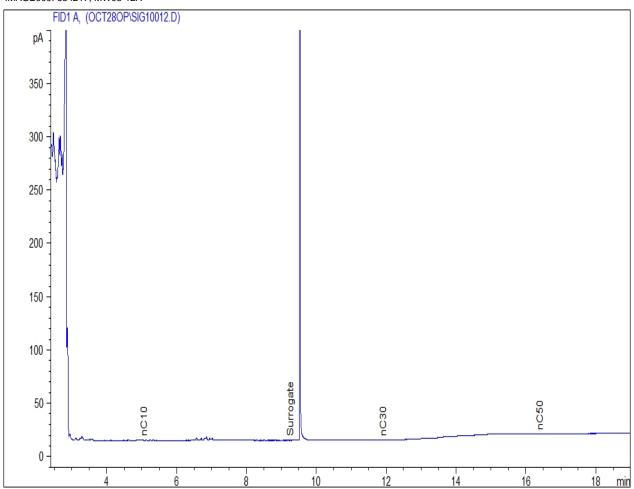
CLIENT NAME: CONOCOPHILLIPS CANADA RES. CORP.

AGAT WORK ORDER: 19C535960

PROJECT: 19-00604 / Village of Marwayne

ATTENTION TO: Ben Pratt





AGAT Graphic Report

Page 15 of 20



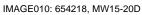
Chromatogram Image

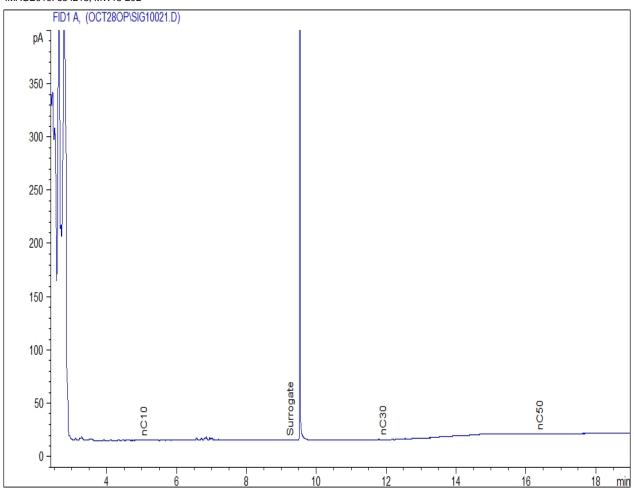
CLIENT NAME: CONOCOPHILLIPS CANADA RES. CORP.

AGAT WORK ORDER: 19C535960

PROJECT: 19-00604 / Village of Marwayne

ATTENTION TO: Ben Pratt





AGAT Graphic Report

Page 16 of 20



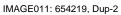
Chromatogram Image

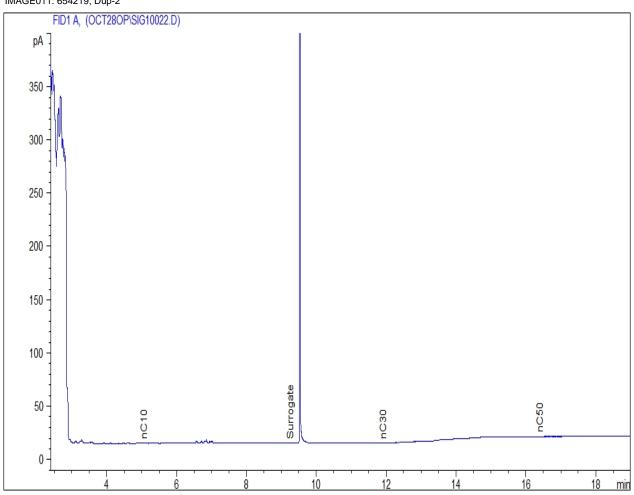
CLIENT NAME: CONOCOPHILLIPS CANADA RES. CORP.

AGAT WORK ORDER: 19C535960

PROJECT: 19-00604 / Village of Marwayne

ATTENTION TO: Ben Pratt





AGAT Graphic Report

Page 17 of 20

Ž
Q
Ш
<
O
D
\supset
Ш
3
#6
, ,

Chain of Custody Record Eme		ies ces Hotline 1-855-AGAT	P: 403-735- 20 We	bearth.ag	3-735-2	771	Arriva AGAT . Date a	Job N	lumbe		10	7030	que	0	
Report Information Company: Millennium EMS Solutions Contact: Ben Pratt Address: Suite 202, 701 - 64 Avenue SE Calgary, AB Phone: 403-510-5153 Fax: LSD: Village of Marwayne (Lots 2 and 3; Block 7; Plan 3194 E Client Project #: including adajcent easements) Project 19-0060	1. Name: Ben leads by the leads lead	2. Name: Lab Data						ess [200% ext D 50%)	Days %)		SEE BACK FOR SURCHARGE BREAKDOWN. CONTACT YOUR CPM FOR ADDITIONAL INFORMATION				
Sampled By: J.Yick & L.Axclson Invoice To Same Yes □ / No Company: CPC c/o MEMS Contact: Address: Phone: Fax: PO/AFE#: Standing Offer #:	□ CCME	☑ AB Tier 1☐ Agricultural☐ Industrial	Single Sampl Page Multip	e Per lle es Per	y;	² H/ЕРН □ BC: LЕРН/НЕРН 511-C22, C23-C60	2-B □ Hg □	hemistry] BC	al L'Fecal L'E.coli Sieve (75μm) L'Texture				HOLD FOR 30 DAYS NO ANALYSIS (Additional Fee) HOLD FOR 30 DAYS AFTER ANALYSIS (Additional Fee)	
12/12	DEPTH DATE/TIME SAMPLED	SAMPLE COMMENT (INTEREO, PRESS MATRIX HAZARDOUS ADDITIONAL)	RVED.	AINERS	Detailed Salinity: □AB □ □ CCME/AB: BTEX/F1-F4	LI BC: BTEXS/VPH/EPH SK: BTEX/TVH/C11-C22,	Soil Metals: ☐ HWS-B ☐ St	Routine Water Chemistry	Landfill: 🗆 AB Class 2	Coliforms: □ lotal □ Fecal Particle Size: □ Sieve (75μm)				HOLD FOR 30 DAYS	
MW11-2D	Oct 24/19 15:15	GW	2	2	Ø										
9 70 MW05-3A B 21/ MW11-3D	Oct 23/19 16:00	GW	2	2	Ø										
// MW11-3D // MW08-8A	Oct 23/19 15:50		2	2											
2/3 MW15-20A	Oct 23/19 14:54	GW	2	2											
74 MW08-9A	Oct 24/19 12:30	GW	2	2											
2M MW08-10A	Oct 23/19 09:45	GW	2	2		-							Ш		
2/6 MW08-11A	Oct 23/19 10:50	GW	2 2	2					_				\perp		
2/7 MW08-12A	Oct 24/19 11:29 Oct 23/19 10:05	GW GW		2		+-	-		_	-		++	\perp		
0 2/8 MW15-20D	Oct 24/19 12:13	GW	2 2	2 2								-	$\perp \perp$		
ples Relinquished By (Frint Name and Sign):			Cyrns	1	IT!								\perp		
n Yick	50CT 2019 e/Time 21:30 Samples	9 0		Pink Copy - Client Yellow Copy - AG/ White Copy- AGA				Page <u>1</u> of <u>2</u> C 41991							

Chai	n of	Custody Record	Emerge	ncy Support Serv	ices Hotli	ne 1-855-AGAT 24		i.agatlai	8245)	0 0	CCME/AB: BTEX /F1.F2	☐ BC: LEPH/HEPH	2 F	ital		SK	□ E.coli	□ Texture					Additions	S (Addft)
Report	Report to:										NALYS													
Compa	ny: N	/: Millennium EMS Solutions Same as COC#:									I D Fecal	ieve (75)					NO ANA	AFTER A						
LABORA USE (LAE	3 ID #)	SAMPLE IDENTIFICATION	DEPTH	DATE/TIME SAMPLED	SAMPLE MATRIX	COMMENTS (FILTERED, PAESERVED, HAZARDOUS*) *ADDITIONAL FEE	#WIS/	CONTAI	NERS	Detailed Salinity:	□CCME/AB:BTEX/F1.F4	☐ BC: BTEXS/VPH/EPH	Soil Metals: THWS-B TSP-B THe TOP	Water Metals: ☐ Dissolved ☐ Total ☐ Hg ☐ Cr ^{e+}	Routine Water Chemistry	Landfill: 🗆 AB Class 2	Coliforms: Total	Particle Size: ☐ Sieve (75µm)	BTEX/F1				HOLD FOR 30 DAYS NO ANALYSIS (Additional Fee)	HOLD FOR 30 DAYS AFTER ANALYSIS (Additional Fee)
1 (2)		DUP-2		Oct 24/2019	GW		2	TI STEEL	2	П	☑		o s	>	~	2	١٥	7	-		-	+	¥	Ĭ
	m	Trip Blank		-	GW		2					+				7		E	7		+	-	1	_
3																		1						
4 5																								
6			-																					
7													1											
8			-							-	-		-	Ш		_		1						
9								-		_	-	-	-		-		-	4		_	_	-		
10										-	-	-	-	\vdash	-	+	+	+	+	_		-	1	_
11										+	-	+	-	\vdash	-	+	-	+	+	-		-	-	-
12											-	+			+	+	-	+	+	-	+	-		-
13											\pm	-	-		\pm		+	+	+	\dashv	+	+	\vdash	-
14											T		1		\forall	-	1	+			+	+	\vdash	-
15										1									11	T				-
L6 L7																								
L7 L8																								
19	-									1		-						\perp		_				
20							-			4	-	-	-			-	1	1	Ш	4	_		_	
21										-	+	+	-	\vdash	-	-	-	+	1-1	+	-	\vdash	_	_
22										-		+			-		+	+	1	+	+	\vdash	-	-
:3										+	+	+	\vdash	-	+			+	++	+	-	\vdash	-	-
4										1	7							+	1	-	-	\vdash	_	-
5										1					\top	+		1	1	+	-	H	+	
noles Relinquish enn Yic noles Relinquish	k	Name and Sign):	Date/Time	172019 Samples	Received By (Print	(Nanyfahd Sign): (ANC CLIMA (Nanyfahd Sign): (Nanyfahd Sign): (ANC CLIMA (Nanyfahd Si			Da	uto/Tie				Pink	Сору	- Clie	ent	F	Page _	2	of	2	===	1
		Name and Signit	Date/Time	1:30 Samples	Received By (Print	Name and Sign).	20	19	Do	ate/fir					w Cop				0	41		2		

	R
Company/Co	nsultant:
Courier:	b/6

AGAT Laboratories

SAMPLE INTEGRITY RECEIPT **FORM**

	9.V C
RECEIVING BASICS - Shipping	
Company/Consultant: CPO / MOMAC	Temperature (Bottles/Jars only) N/A if only Soil Bags Received
	FROZEN (Please Circle if samples received Frozen)
Courier: Prepaid Collect	1 (Bottle/Jan/21/4) +6 =10 °C 2(Bottle/Jan) 3.04 3.14 4.0 = 3.10 °C
Waybill#	3 (Bottle/Jar) 6 +5 +4 = 0 °C 4 (Bottle/Jar) + + = °C
Branch: EDM GP FN FM RD VAN LYD FSJ EST Other:	5 (Bottle/Jar)++=°C 6 (Bottle/Jar)++_=°C
	7 (Bottle/Jar)++=°C 8 (Bottle/Jar)++_=°C
If multiple sites were submitted at once: Yes	9 (Bottle/Jar) + + = °C 10 (Bottle/Jar) + + = °C
Custody Seal Intact: Yes No NA	(If more than 10 coolers are received use another sheet of paper and attach)
TAT: <24hr 24-48hr 48-72hr Reg Other	LOGISTICS USE ONLY
Cooler Quantity:	Workorder No: 19031700
TIME SENSITIVE ISSUES - Shipping	Samples Damaged: Yes No If YES why?
ALREADY EXCEEDED HOLD TIME? Yes No	No Bubble Wrap Frozen Courier
WELENAL EXCEEDED HOFD LIMES, A68	Other:
Inerganic Tests (Please Circle): Mibi , BOD , Nitrate/Nitrite , Turbidity , Microtox , Ortho PO4 , Tedlar Bag , Residual Chlorine , Chlorophyll* ,	Account Project Manager:have they been notified of the above issues: Yes No
Chloroamines*	Whom spoken to: Date/Time:
Earliest Expiry:	CPM Initial
Hydrocarbans: Earliest Expiry w/ methanol vic/	General Comments:
SAMPLE INTEGRITY - Shipping	- Samples Mixed 14
Hazardous Samples: YES (NO) Precaution Taken:	- Sauples Mixed 14
Legal Samples: Yes No	2 Coolers
International Samples: Yes No	
Tape Sealed: Yes No	
Coolant Used: Icepack Bagged Ice Free Ice Free Water None	

* Subcontracted Analysis (See CPM)

Date issued: October 05, 2015 Document ID: SR-9505.003

Page 1 of 1

AGENDA ITEM #6.1



ConocoPhillips Canada Resources Corp. Former BA Oil Bulk Plant (Outlet #28394) Village of Marwayne, AB May 27, 2020

APPENDIX D: MILLENNIUM EMS SOLUTIONS
THIRD PARTY RELIANCE AGREEMENT

19-00604-00

Third Party Reliance Agreement

PARTIES

This Agreement made this • day of • between:

and Millennium EMS Solutions Ltd.

#148, 2257 Premier Way Sherwood Park, AB

T8H 2M8

Attn.: hereinafter called "Third Party"

Attn: Michaela Waldvogel-Smith hereinafter called "Millennium"

Background

Third Party wishes to rely on the information presented in the report entitled "2019 Groundwater Assessment – Former British American Oil Bulk Plant and Service Station (Outlet #28394), Marwayne, Alberta" ("Report") and prepared for "ConocoPhillips Canada Resources Corp." ("Client"). Millennium has agreed to allow the Third Party to rely on the contents of the Report based on the terms and conditions below. NOW THEREFORE, in consideration for the opportunity to use the Report in accordance with the project objectives and scope of work identified in the Report, Third Party agrees as follows:

- 1. **EXTENT OF AGREEMENT.** This Agreement represents the entire agreement between Millennium and Third Party and supersedes any prior negotiations, representations, or agreements, either written or oral. This Agreement may be altered only by written instrument signed by authorized representatives of both Third Party and Millennium.
- LIMITATIONS. The limitations and assumptions stated in the Report in association with any closure statement continue to apply to the use of the Report by Third Party.
- 3. **CONFLICT OF INTEREST.** The Third Party may have an interest in the Report that conflicts with the interest of Client. Millennium takes no responsibility for claims, liabilities, damages or expenses that arise because of such conflict.
- 4. NO WARRANTY. Millennium expressly disclaims any and all warranties in connection with the Report. This disclaimer of warranties includes, without limitation, any warranty that the Report and any associated site investigation work has uncovered all potential environmental liabilities associated with the property that is the subject of the Report. Millennium disclaims any warranty of the completeness or accuracy of information supplied to Millennium that was relied upon in the preparation of the Report. Third Party waives any claim against Millennium, its officers, employees, agents, assignees and successors as a result of use by Third Party of the Report.
- 5. INDEMNIFICATION. Third Party agrees to defend, indemnify, protect and hold harmless Millennium and its officers, employees, agents, assignees and successors from any and all claims, liabilities, damages or expenses, including but not limited to delay of project commencement or completion, reduction of property value, fear of or actual exposure to or release of toxic or hazardous substances, or conflicts of interest, whether foreseeable or unforeseeable, which may arise directly or indirectly, to any party, as a result of use by Third Party of the Report.
- 6. LIMITATION OF LIABILITY. Notwithstanding any other provision of this Agreement, Third Party agrees to limit Millennium's and its officers, employees, agents, assignees, and successors liability due to professional negligence and to any liability arising out of or relating to this Agreement, to one thousand Canadian dollars (CAD\$1,000.00). Furthermore, Millennium shall not be liable for consequential, incidental or indirect damages as a result of use by Third Party of the Report.
- 7. EXCLUSIVE USE. Use of the Report, including all information and recommendations prepared or issued by Millennium within the Report or pertaining to the Report, are for the exclusive use of the Third Party. No other use is authorized, including distribution to any other party without Millennium's prior written consent, which may be arbitrarily withheld. Third Party releases Millennium from liability and agrees to defend, indemnify, protect and hold harmless Millennium and its officers, employees, agents, assignees and successors from any and all claims, liabilities, damages or expenses arising, in whole or in part, from such unauthorized distribution.

Third Party acknowledges that the terms and conditions above constitute a valid and binding agreement between Third Party and Millennium.

Name of Third Party:					
Ву:					
Title:				-	
Date:				_	



ConocoPhillips Canada P.O. Box 130, Station M 401 - 9th Avenue S.W. Calgary, Alberta T2P 2H7 (403) 233-4000

May 27, 2020

Village of Marwayne Box 113 Marwayne, Alberta, TOB 2XO cao.marwayne@mcsnet.ca

Attention: Ms. Shannon Harrower

RE: Former Gulf Bulk Plant and Service Station, Marwayne, AB

Please accept an electronic copy of results from the 2019 Groundwater Assessment Program completed on Lots 2/3, and the roadways within the Village of Marwayne. The Program was associated with the Former BA Oil Bulk Plant (Outlet #28394) and the Former Suncor Energy Service Station. The data summary letter was titled:

> Millennium EMS Solutions Inc., 2019 Groundwater Assessment – Former British American Oil Bulk Plant and Service Station (Outlet #28394), Marwayne, Alberta, dated May 27, 2020.

Please call should you have any further questions.

Sincerely,

Thy HMan Cate Hydeman, PGeol

(403) 532-3724

cate.hydeman@contractor.conocophillips.com

Senior Remediation Coordinator

ConocoPhillips Canada

From: Kelly Applegate
To: Shannon Harrower

Subject: Re: Utilization of Village Water Well

Date: May 28, 2020 9:44:16 PM

Hi Shannon,

Minor Ball would like to buy the well that we are currently using. As per our conversation, we hope that the Village will sell it to us for a very reasonable price.

Thanks, Kelly

Sent from my iPhone

On May 21, 2020, at 3:06 PM, Shannon Harrower <cao.marwayne@hmsinet.ca> wrote:

Good afternoon Kelly,

My name is Shannon Harrower and I am the new CAO for the Village of Marwayne. I received your contact information from Joanne Hughes at the AG Society whom advised that you would be my best point of contact in regards to the decommissioning of water well #3. As I understand it, minor ball currently utilizes water from Well #3 located by the water treatment plant during the summer months. However, being that there is a cost associated in keeping this well operational, and the Village is unable to use the water for any other purpose, Council has elected to decommission the well.

My question to you is whether or not there is interest from minor ball in taking over this raw water well. If so, the Village would sell the water well to minor ball and thus, no longer be responsible for the ongoing maintenance/operation costs. Comparatively, should minor ball not be interested in taking over this well, the Village would move forward in having this well decommissioned within the next month and it would subsequently no longer be available for use.


If you could please let me know by noon on May 29^{th} , 2020 as to whether or not minor ball is interested in taking over the raw water well that would be greatly appreciated. Should I not hear from you, I will be moving forward in getting this project scheduled and carried out accordingly.

Should you have any questions, please do not hesitate to contact me. Thank you.

Shannon Harrower, BAH

Chief Administrative Officer <image001.jpg>





County of Vermilion River 14 Marwayne Area Structure Plan Location of the Marwayne Water Wells are: Water Treatment Plant We||#1 Well#3 Well #5 Well #4

From: <u>Darrell Denis</u>

 To:
 cao.marwayne@hmsinet.ca

 Subject:
 Water well Quote

 Date:
 March 22, 2020 11:11:12 AM

Good morning Mrs. Harrower

Please find attached the quote for the water well casing cut offs.

** Town of Marwayne is responsible for any land access permits**

** Quote is for thawed ground conditions **

Well #s 3,4 & 5 as per drawings (# 5 is priority) \$5250.00 plus GST per well

This includes:

One time Mob / Demob equipment and man power (Well experienced hoe operator and

spotter / labourer)
Place Ab first calls
Line locates
Hydrovac

Strip top soil & sub soil as per Ab regulations

Dig to a dept. of 9' and cut off / dispose piece of casing

Backfill / compact soil and place sub & top soil as per Ab regulations

Cleanup any surface rocks and reseed grass (If needed) on disturbed area.

Thank you for this opportunity to supply you with this quote

Darrell Denis
Construction / Pipeline Consultant
DAR - DEN ENTERPRISES INC.
P.O. Box 2974
Lloydminster, AB T9V 2J3
Cell: 780-871-8149
dardenent@gmail.com

Page 66 of 91



Box 1189 Lloydminster, AB/SK S9V 1G1 Phone: (780) 875-2409 george@mcallisterdrilling.ca Invoice No. Quote
Update Date: June 5, 2020

Address:

Bill To: Village of Marwayne Box 113

Marwayne, AB T0B 2X0

Contact: Shannon Harrower
Phone: (780)847-3962
Email: cao.marwayne@hmsinet.ca

Rig #: Supervisor:

Scope of work: Abandonment of one (Water well #3) source water wells for the Village.

Services	Units		Cost Per Unit	Amount
Cost to pull pumps out of wells:				
Service Rig travel & Labour	2.5	hrs	\$135.00	\$337.50
Cost of abandoning two wells:				
Mobilization & Demobilization(includes frieght on materials	1.5	hrs	\$450.00	\$675.00
to site)(water truck , grout machine , crew truck and crew)				
Rig time to abandone one holes (install material)	2	hrs	\$450.00	\$900.00
Chlorine (L)	1	wells	\$48.00	\$48.00
Bentonite chips-client will use after cutting casing off below gd.	6	bags	\$24.00	\$144.00
Clean frak-sand (fill open area through water zones)	10	bags	\$24.00	\$240.00
Bentonite Grout seal (pumped from bottom of casings to surface)	18	bags	\$28.00	\$504.00
Note:				
*McAllister Drilling will supply a Water truck but client will supply a	access to v	vater		
*Client is responsible to dig down below ground level and cut off ca	sing and	ар.		
*Client is resposible for removing any building that are over wells t	o be aban	doned.		
*Third party charges are cost plus 10%				
*Access is the resposibility of the client.				
*Water and disposing of waste is the resposibility of the client.				
*All extra rig time, safety, standbye, etc is charged @ \$450/hr.				
*Pumping materials wil be left on site unless requested removal by	client.			
G.S.T # R874304710 RT0001 Invoice Subtotal				\$2,848.50
			GST 5%	\$142.43
			TOTAL	\$2,990.93

From: neil@infrasol.ca

cao.marwayne@hmsinet.ca To: FCM Grant Application Subject: May 19, 2020 2:10:49 PM Date:

Attachments: image001.png

Hi Shannon

Great news!

This week, the FCM has announced that the Municipal Asset Management Program (MAMP) is now live and accepting applications. The Village of Marwayne is eligible under this program, regardless of whether you received a MAMP grant in the last round of funding or not.

At no cost or obligation to you, as our friend and/or existing DOT client, we are happy to assist you by writing the grant application on your behalf. As per the last round of funding, the MAMP program will provide you with a \$50,000 grant to improve your asset management practices on an 80/20 split for:

- Asset condition assessments
- Asset management plans, polices, and strategies
- Asset-related data collection and reporting
- Training, education, and knowledge transfer
- Purchase of asset management and capital planning software

While the application deadline for the MAMP Program is October 2022, we estimate that only 1200 municipalities will receive funds, so it is important to act now. In the last round of MAMP funding, we had a 100% success rate for attaining requested funds.

Please email or call me and I will ensure you whatever grant money you can use. We will need a brief (15-30min) conversation with you to get started. From that point, our team can write the grant application on your behalf, saving you a few days of work to complete it yourself.

Best,

Neil Roberts

President



6925 Century Ave #100, Mississauga, ON L5N 7K2 T: (289) 334-0849 | C: (647) 801-6401 neil@infrasol.ca | infrasolglobal.com

NOTICE: This e-mail message (including all attachments) and any printed, copied, saved or other renditions of it or of any part of its contents is confidential and is intended only for the use of the recipient(s) named above, and may be legally privileged. If the reader of this message is not the intended recipient, you are hereby notified that any review, printing, dissemination, distribution, disclosure, or copying of this communication, or any of its contents, is strictly prohibited. If you have received this communication in error please 'Reply to Sender' immediately and erase and delete this entire e-mail.



📤 Tread lightly... please consider the environment before printing this e-mail

 From:
 dallas@infrasol.ca

 To:
 cao.marwayne@hmsinet.ca

 Subject:
 MAMP Summary

 Date:
 June 5, 2020 8:41:21 AM

Attachments: image003.png

Asset-management-readiness-scale-tool.xlsm

sample-resolution.PDF

Hello Shannon,

As promised, I am sending further description of the types of activities along with an estimate of cost for the items from our discussion. I have attached a copy of the sample council resolution letter provided by FCM that will be needed as part of the final application package and the readiness scale that needs to be completed before we can start the application as well.

As a reminder, funding on this round is given on a 90/10 split for municipalities under 1,000 in population.

Eligible MAMP Projects Recommended:

Asset Assessments - \$45,255

• This is a healthy budget. We should be able to tackle more than one asset class for this amount. Likely priority candidates are your water system and facilities. A roads study was done during the last round of MAMP funding so that data will still be fairly new, and will be highly useful still with the use of our DOT software.

Asset Management Plans, Policies, and Strategies

Update of Corporate AMP with new assessment data \$5,000

Training, Organizational Development and Knowledge Transfer – We generally recommend that **\$2,500** be set aside for these activities.

- Training for staff or elected officials
- Establishment of asset management committees or working groups
- Adoption of new asset management systems

Implementation of DOT All Asset Capital Planning and Asset Management Solution

- DOT All Asset Solution
 - \$2,000 Upfront Fee
 - \$800 Annual Maintenance Fee

TOTAL PROJECT FUND ALLOCATION:

Project Item	Estimated Cost		
Facilities Assessment	\$42,255		
Asset Management Plan Update	\$5,000		
Training Activities	\$2,500		
Implementation of Software	\$2,800		

TOTAL	\$55,555
TOTAL CONTRIBUTION FROM FCM	50,000
TOTAL TOWN CONTRIBUTION	\$5,555

Please review the above and have some internal conversation about which activities listed here will best benefit your organization. One other thing to consider is the capitalization of the ongoing maintenance fees for the DOT software. As the \$42,000 available for assessments is quite high, we could use remaining funds from this item to capitalize the cost of the annual maintenance fees this year and remove/reduce annual maintenance fees for few years (exact numbers depend on what funds are available). We take this approach when municipalities would prefer to keep the software was a Capex rather than Opex, and also allows us to take full advantage of this grant!

I will reach out in a few days to follow up, however if you have any questions in the meantime, please do not hesitate to reach out.

Regards,

Dallas Watson

Vice President - Business Development



151 5103 35 Avenue SW, Calgary, AB, T3E 6L9

C: (587) 832-5992

dallas@infrasol.ca | infrasolglobal.com

NOTICE: This e-mail message (including all attachments) and any printed, copied, saved or other renditions of it or of any part of its contents is confidential and is intended only for the use of the recipient(s) named above, and may be legally privileged. If the reader of this message is not the intended recipient, you are hereby notified that any review, printing, dissemination, distribution, disclosure, or copying of this communication, or any of its contents, is strictly prohibited. If you have received this communication in error please 'Reply to Sender' immediately and erase and delete this entire e-mail.

Please tread lightly... consider the environment before printing this e-mail

MINUTES OF THE MEETING OF THE VERMILION RIVER REGIONAL WASTE MANAGEMENT SERVICES COMMISSION HELD ON MAY 26, 2020, VIA ZOOM

PRESENT:

Chair: L. Wolgien
Vice-Chair: R. McDonald

Directors: T. Pollard; D. Bergquist; M Baker: G. Barr; J. Thompson;

K. Haney; S. Hryciuk

CAO: S. Schwartz

ABSENT:

None.

The meeting was called to order at 6:02 P.M.

AGENDA:

Additions to Agenda:

Old Business: G, Barr - Cardboard Recycling - Town of Vermilion

MOVED by T. Pollard that the agenda be adopted with the above additions.

Carried.

MINUTES OF THE MEETING OF APRIL 28, 2020:

MOVED by S. Hryciuk that the minutes of the meeting of April 28, 2020, be adopted as presented.

Carried.

APRIL 2020 FINANCIAL REPORT:

S. Schwartz presented the financial report for April 2020, and provided explanations as required. The April 2020 report showed a balance of \$137,574.48 in the operating account. The capital reserve account increased to \$539,573.77, due to an interest payment received. The operating reserve account increased to \$226,417.48, due to interest payments received. The Closure/Post-Closure reserve account increased \$109,472.38, due to an interest payment received.

MOVED by T. Pollard that the April 2020 financial be accepted as presented.

Carried.

MUNICIPAL REQUISITION REPORT:

S. Schwartz presented the April 2020 municipal requisition report for information.

ACCOUNTS FOR APPROVAL:

S, Schwartz presented the April 2020 cheques numbered 5649, 5650, and 5665 to 5681, and the debit memos and credit card charges from April 2020, and provided explanations as required. J. Thompson asked about the cheque to JKD Excavating, and S. Schwartz explained that the cheque was for furniture removal from the satellite transfer sites.

MOVED by S. Hryciuk that the cheques numbered 5649, 5650, and 5665 to 5681, and the debit memos and credit card charges be accepted as presented.

Councillor Reports Page 71 of 91

Minutes of the Meeting of the VRRWMSC on May 26, 2020

Carried.

VERMILION TRANSFER SITE OUTSTANDING ACCOUNTS:

The Vermilion transfer site outstanding accounts report was presented for information. S. Schwartz explained to the Board that she has been working with the Total Oilfield Services payable staff, and it appears that a cheque that they said was written in January 2020 has not been received. They are trying to track the cheque.

MAY 2020 CHIEF ADMINISTRATIVE OFFICER'S REPORT:

S. Schwartz presented the May 2020 Chief Administrative Officer's report, and provided explanations as required.

MOVED by K. Haney that the May 2020 Chief Administrative Officer's report be accepted as presented.

Carried.

BUSINESS ARISING FROM THE CHIEF ADMINISTRATIVE OFFICER'S REPORT:

- 1. S. Schwartz explained that the signs at the gates of all the transfer sites were placed twenty years ago when the sites opened, and the wood background is rotting on most of them. The sign at Kitscoty is being repaired and rehung as it fell off. S. Schwartz will get a quote for the price of replacement signs with updated information, and then present it to the Board. It was suggested that alternatives to the wood backing could be considered, depending on cost. ACQ treated lumber or laminated aluminum could be used as a backing.
- 2. S. Schwartz informed the Board that all of our transfer sites have been experiencing large volume increases this spring in all areas, including household waste, furniture, tires, e-waste, metal, paint, burn material and oil, since the pandemic. Traffic at all sites has also increased accordingly. There may be some noticeable increases on year-end totals and removal costs as result of these unprecedented volumes.

FOR INFORMATION:

1. Changes to Used Paint Recycling:

S. Schwartz explained that we have recently found out that empty used paint cans that are going into the paint recycling bins at our sites are not being recycled. The contractor is putting them into household waste. In order to save space in our paint recycling bins, we are going to have empty paint cans put into the household waste bins at site. Our paint recycling bins will only be used for cans that have used paint in them.

2. Pilot Project for Changes to Electronic Waste:

S. Schwartz explained that ARMA has received a Grant from the Alberta Government to run a pilot program that will expand their current e-waste recycling program. The current program allows for recycling of televisions, computers, printers, and computer peripherals. Televisions are collected on pallets at the satellite sites, and in a sea-can at the Vermilion site. The computers and peripherals are collected in metal cages. Included in the pilot project will be audio-visual equipment, cellphone and wireless devices, electronic gaming devices, small home appliances, portable power tools, toys, musical instruments and solar panels. There will be no charge for

Page 2 of 4

Councillor Reports Page 72 of 91

g .	" C.J. M. O.C. M. O.C.	200	
	Minutes of the Meeting of the VRRWMSC on May 26, 20	<i>120</i>	
	The meeting adjourned at 6:55 P.M.	t r og paga vester	
	These minutes have been adopted in their entirety a	t the June 23, 2020, meeting.	
	Chair	Date	

			\$
			9
			The second secon
			Page 4 of 4
			8

Councillor Reports Page 73 of 91

From: <u>Dwight Dalton</u>
To: <u>Shannon Harrower</u>

Cc: Courtney Clark; Amanda Tuplin
Subject: RE: Quote for Garbage Dumpsters
Date: June 4, 2020 11:54:10 PM

Shannon,

The largest bins we have right now are the 30yd Roll-Off bins. They are approximately 20ft long x 8ft wide x 5ft high. They have an end gate that swings open on the back so you can walk heavier material inside or throw material over the top. We have lots of these available. As this is for the Village we will not charge you delivery fees or bin rentals, only dumping fees (haul rate) and landfill fees.

We have a few options on where to take the material and there are some Pros & Cons.

- 1. We can haul the material to the Vermilion Transfer Terminal but we will have to call ahead to schedule the loads in at the terminal. They are quite sticky on what they want to accept and they do not like wood mixed with other garbage. Clean wood only can go in the burn pile. Depending on the type of furniture, it might not be accepted as clean wood. We will have to call Fran at the terminal and tell her exactly what we are bringing in. This option also requires us to travel the most distance and is the higher haul rate at \$340.00/each bin. The landfill fees will be \$115.00/tonne.
- 2. We can haul the material to the Lloydminster Landfill and we do not have to book ahead which makes it convenient for everyone. They are not quite as sticky when it comes to mixed loads. If the material is all clean wood like 2x4s and such, they do like to put it in a separate pile for shredding but not if there are branches or tree limbs mixed in. This option requires us to travel the least distance and is the lessor haul rate at \$230.00/each bin but the City of Lloydminster landfill fees are the highest at \$135.00/tonne.
- 3. We have a very good relationship with another landfill east of Lloydminster in the R.M. of Wilton. We do not have to book ahead and have access 24/7/365. They are not that sticky and you could mix (almost) everything. The travel distance is right in the middle of Option 1 & 2 for a haul rate of \$275.00/each bin. The operators of the landfill, like ourselves, are very community minded when it comes to working with towns/villages and I could negotiate a landfill fee of \$110.00/tonne. This is our preferred option.

NO METAL. All of the landfills require scrap metal to be separated from all other waste. If you need to dispose of scrap metal a separate bin or separate load will be required and it has to come to Lloydminster. White Goods like fridges, stoves, washers, dryers etc. must also be separate and come to Lloydminster. There is a surcharge for White Goods at \$25.00 each. All of the landfills have a surcharge for tires (based on size) and a surcharge for mattresses at \$25.00/each. No liquids, oil, batteries, propane/fuel tanks, chemicals or hazardous waste.

There is a 5% Environmental Fee and GST is extra to the above prices.

If you have any questions or require more information please email or call 780-875-4100 Toll Free 1-877-475-4100 or my cell phone 780-871-4115.

Thanks, Stay Safe.

Dwight Dalton
President/Director
Quik Pick Waste Disposal
Blue Wave Recycling
Border Steel
Lloydminster, Alberta
1-877-475-4100

QUIK PICK WASTE DISPOSAL IS A 100% LOCALLY OWNED FAMILY BUSINESS

From: Shannon Harrower <cao.marwayne@hmsinet.ca>

Sent: Thursday, June 4, 2020 5:07 PM

To: Dwight Dalton <dwight.dalton@quikpick.ca>

Cc: Courtney Clark <dispatch@quikpick.ca>; Amanda Tuplin <accounts@quikpick.ca>

Subject: RE: Quote for Garbage Dumpsters

It will be a mix of garbage (old magazines, wood, furniture, etc.). I would ensure my team separates metal and things of that nature to bring it to the landfill separately. Essentially, I want to be able to have them fill the bins so that we don't have to make a hundred individual trips with a trailer for all the garbage in the home/outbuildings.

Shannon Harrower, BAH

Chief Administrative Officer

Village of Marwayne
Box 113, 210 2nd Ave S
Marwayne, AB TOB 2X0
780-847-3962 P
780-847-3324 F
marwayne@mcsnet.ca
marwayne.ca

From: Dwight Dalton < dwight.dalton@quikpick.ca

Sent: June 4, 2020 4:34 PM **To:** cao.marwayne@hmsinet.ca

Cc: Courtney Clark < dispatch@quikpick.ca >; Amanda Tuplin < accounts@quikpick.ca >

Subject: RE: Quote for Garbage Dumpsters

Hi Shannon.

You say you want the largest bin possible, what type of garbage is it going to be? We have to be careful as some people order a very large bin, then overload it making it too heavy to legally transport to the landfill.

Dwight Dalton President/Director Quik Pick Waste Disposal Blue Wave Recycling Lloydminster, Alberta 1-877-475-4100

QUIK PICK WASTE DISPOSAL IS A 100% LOCALLY OWNED FAMILY BUSINESS

From: Courtney Clark < dispatch@quikpick.ca>

Sent: Thursday, June 4, 2020 3:37 PM

To: Dwight Dalton < dwight.dalton@quikpick.ca> Subject: FW: Quote for Garbage Dumpsters

From: Shannon Harrower < <u>cao.marwayne@hmsinet.ca</u>>

Sent: Thursday, June 4, 2020 3:35 PM To: Courtney Clark < dispatch@quikpick.ca> Subject: Quote for Garbage Dumpsters

Good afternoon,

As per our telephone conversation this afternoon, the Village of Marwayne is in search of a quote for the largest garbage disposal bins you have for a land clean up project in our community. We would most likely require 2-3 bins (if possible) as the project is large in scale.

If you could please provide me a quote (per bin) by 12pm tomorrow June 5th in so that my Council may review the costs that would be greatly appreciated.

Thank you.

Shannon Harrower, BAH

Chief Administrative Officer

Village of Marwayne Box 113, 210 2nd Ave S Marwayne, AB TOB 2XO 780-847-3962 P 780-847-3324 F marwayne@mcsnet.ca

CHIEF ADMINISTRATIVE OFFICER REPORT

MEETING DATE: JUNE 8TH, 2020



ADDRESSING SERVICE NEEDS

• URE Land Clean up

- Administration has obtained quotes from Quik Pick Lloydminster for garbage disposal services for the URE Land Clean Up Project. The rates vary depending on the types of material being disposed of. A quote is attached hereto.
- Administration has also scheduled Copeland Auctions to complete a site
 assessment later this week. Once completed, administration will have a clear
 idea as to whether or not it is worthwhile to proceed with an auction for the items
 contained within the home and outbuildings.

• ACE Reroute Project

- On May 27th the contractors for the ACE waterline reroute project met to discuss the new trajectory in the back alley north of 3rd street between 2nd avenue and the westerly Village limits.
- Brent Romanchuk will be following up with us closer to the project commencement date.

PLANNING FOR GROWTH AND CHANGE

Kings Energy Group

Received an email regarding property South of Saunders' old shop. Kings Energy
has interest in putting a cardlock on the parcel zoned highway commercial. I've
contacted land titles to see who the owner of the parcel is prior to moving
forward with a response.

Walking Trail Project

 Received feedback from Ken and Sandra Kneen regarding their interest in submitting a quotation for the walking trail project. They will be proceeding with a submission by June 15th for consideration by Council on June 22nd.

SAFE, CARING & ACTIVE COMMUNITY

Coronavirus (COVID-19) Pandemic

- Re-opening plans are currently underway for municipalities in the coming weeks. In speaking with our neighbors, it appears that the goal to reopen would be on July 1st. Being that this is a holiday, my recommendation would be that we plan to re-open our doors to the public on Monday July 6th.
- We would limit the amount of residents/members of the public to one (1) person in the office at a time and implement a mandatory hand sanitizing station in between the main door and the office door. Masks will be available should persons feel more comfortable wearing them however any persons with symptoms, exposed to a person with symptoms, or persons whom are sick will be denied entry to the Village office to protect our staff's safety.

BOX 113 MARWAYNE AB ToB 2Xo

780-847-3962

CAO.MARWAYNE@MCSNET.CA

PURSUING OPERATION & ORGANIZATIONAL EXCELLENCE

• 2020 Tax Notices

 Tax notices have been mailed out and the website has been update linking the Village's 2020 budget document.

• Healthy Communities Grant Program

o The Alberta Blue Cross grant program for walking trail project has unfortunately been suspended and will not be accepting applications for 2020. The program is scheduled to resume in June 2021, just in time for Phase 2 of our project.

ATTACHMENTS

- 1) Chief Administrative Officer Action List
- 2) Garbage Dumpster Quote

BOX 113 MARWAYNE AB ToB 2Xo

780-847-3962

CAO.MARWAYNE@MCSNET.CA





CHIEF ADMINISTRATIVE OFFICER ACTION LIST

ltem	Description	Resolution #	Staff Responsible	Status	Notes
		Planning for Gro	wth and Change		
Assessment Review Board	Estimated costs for the required documents and contributions from each community will be brought back to each council for ratification before proceeding towards engagement of a Law firm.	2018-11-2V: Be it resolved the Council of the Village of Marwayne agrees in principle to participate in the establishment of a Regional Subdivision and Development Appeal Board, and a Regional Assessment Review Board for the Vermilion River Regional Alliance municipalities.	Doug Rodwell (City of Lloydminster) to hire RMRF legal. Legal – Estimates maximum \$10,000 cost shared at 50% costs x \$0.72/per capita. Sharon Williams – Kitscoty Project coordinator	In progress	Council reviewed 6/10/19, no feedback. Waiting of other municipalities now. Jordan tried pushing the project along again on July 22nd, Aug 21st, Octa 16th. Email sent on January 15, 2020 to all neighboring CAO's to get a status update on the development of the agreements. Municipal Affair has advise we may get an extension, but that the would like copies of the agreements as soon as possible. Spoke to Sharon from Village of Kitscoty of January 15 and she has advised that draft agreements will be circulated by the end of the week. Submitted our request for an extension to Jordan on January 15, 2020. Extension has been approved to May 20, 2020 and meeting has been scheduled for February 4th, 2020 in Kitscoty with subsequent meeting to be held on March 3rd in Lloydminster. CAOs to bring to Council and reconvene on March 20th with outcomes.
Marwayne Sustainability Plan Version 3	Version 2.0 completed in July 2013 in partnership with the AG society (CDO position).		Council / CAO / V3	Deferred to 2021	Due for revision in 2019-2020. Included in CAO rep for January 20, 2020 for Council direction. Defer t 2021 in order to focus on MDP, ICF and IDP.

		Addressin	g Service Needs		
ltem	Description	Resolution #	Staff Responsible	Status	Notes
Ure/Industrial Land	Purchased in 2019, need to move forward with a plan for it. Can use IDP ACP grant funds to hire CVR planning to create a multi-lot scoped ASP. Bob at AB Hub might have ideas to move forward and would attend a council meeting.		Council/CAO/Public Works for lot clean up	In progress	Need to clean up buildings and have them cleared so that the land is ready for development. Can begin to carry out in the spring when access is simpler. Look at the implications of subdividing the land for potential commercial buyers. Quotes for clean up have been obtained to move forward with step 1.
2020 Economic Development Committee Project	October 28, 2019 was the last EDC Meeting		CAO	In progress	Need design quotes and AB transportation rules for roadside signage. Schedule meeting in early 2020 - looking at June due to ongoing pandemic. Finalizing compilation of responses to schedule meeting date/time.
Residential Development	Some lots on Center Street are 25ft. Actively trying to sell serviced residential lots.	2017-11-24-V	Karen Lapointe Remax Agent 780-205-1800. karenlapointe@remax.net. Merlynn @ land titles 780- 643-1392		In September 2019, renewed agreement with Remark for listing residential properties for development. Multiple downtown lots on one title and registered prior to 1950. Village must separate the lots. Plan cancellation by
Municipal Development Plan	\$30,879 in ACP grants available to do a new MDP. Applied for another extension for the ACP grant with a deadline to spend the funds and receive deliverables of February 29, 2020.	2019-11-10V	CAO in conjunction with Nick from V3	Almost Complete	Met with Council on Monday December 2, 2019. Requested questionnaires to be returned within two weeks for processing (all submitted). Draft to be finalized in January 2020. Administration has completed everything on our end with respect to advertising for the open house on March 9th. V3 has finalized the materials and Council is now able to move forward with adoption pending the scheduling of a public hearing. Public hearing scheduled.

Westview Park	Playground inspection received 11/9/2018 with 15 non compliance issues identified.	15-Aug-16	Keri Debnam – Volunteer Keri.debnam@hotmail.co m. CAO and Foreman	In progress - almost complete	Completed the CVR grant claim on October 8, 2019. Jordan received report 11/14, signage and parts ordered. Last item required is more sand for the playground - CAO obtained quote from Feldspar in Lloydminster and will order the required 150 yards as soon as the weather gets nicer to ensure we meet all of the requirements identified in the report. Sand is ordered and will be delivered mid June.
Raw Water Wells	Marwayne connected to ACE in February 2019. Kitscoty is taking the lead on decommissioning because they were connected 4 months before Marwayne. Regional utility operator Carry Grant uncertain of expenses, Keeping the power lines connected to the wells is at the expense of approximately \$200/month.	Discussed on January 6, 2020 with Council. Given the go ahead to proceed.	CAO/Utility Operator Carry Grant/Kathryn Stacey – AEP - Supplied forms to cancel the wells	In progress - almost complete	If a farmer wants the wells, license gets cancelled and they have to submit new application. Offered to CVR in August 2019 but received response in December 2019 that they are not interested in the wells at this time. Decommissioning is the next step. CAO contacted Sharon at the Village of Kitscoty for pricing on filling in the wells - they used McAllister Drilling and their costs were approximately \$11 000. They also utilized their own staff to assist in the project to save on additional costs as much as possible. Discussed the next steps at the January 14th staff meeting - CAO to contact McAllister for a quote and proceed with decommissioning/sale of wells. Quote has been obtained, currently waiting on minor ball and landowner as to whether or not they are interested in purchasing the wells prior to moving forward with the project in the spring. Farmer and Minor Ball want the wells, only need to decommission one.

Minister of Service Alberta	Jordan requested information on what we are doing for broadband in October 31, 2019 letter.	Correspondence brought to November 4 Council Meeting.	Cheryle delegated this to George Rogers at VRRA on 11/4/2019	In progress	Waiting on George. Broadband moving forward in Vermilion as per VRRA AGM on January 23, 2020. Cheryle provided study and USB to CAO on January 24, 2020. Waiting on new quote from Vermilion as we were advised the cost would be decreasing. Check budget to see what funds we can set aside moving forward. Will incorporate upon receipt from our assessment at the end of February 2020. CVR and Lloydminster have pulled out of VRRA.
Item	Description	Resolution #	Staff Responsible	Status	Notes
	•		•		110100
	,		ng Community		

Brownfield Contaminated Lots

Management Plan sitting on Alberta karen.gervais@gov.ab.ca 31, 2019 to respond to our demands for full Environment desk since March 2017. (talked to on 2/21/18, remediation. No reply. Meeting scheduled for As of March 2018 it is in the queue 3/6/18, 5/14/18. Emailed January 23rd with Conoco Phillips to review the and nowhere near being reviewed. remediation plans. Wrote and mailed letters May 30, for update on 12/3 - no 2019. They replied in July 2019 and have until Suncore Site Lot 2: Remedial Action anticipated date. Paul Plan. In regards to Lots 2 & 3, Block 7, Gordon from Suncor 604-October 2019 to reply with results. Never got Plan 3194ET, the Village of Marwayne 933-2664 or anything after October 31, 2019. Cancelled their will not execute the Environmental pgordon@suncore.com. meeting with CAO for January 22, 2020 - awaiting to Indemnity agreement with Ranek Talked to on 3/23/18 and reschedule for a later date. The Village's approach 09-Dec-13 Enterprises to facilitate the sale of 5/10/18. Donna Szemesi will now be to push for full remediation of Lots 2 and these lots as this would be in direct from ConocoPhillips 403-3 and its undeveloped road and back alley, so that contrast to the "polluter pays" 260-1820 or it can offer the lands for sale knowing that it meets principles in the Environmental donna.i.szemesi@cop.co tier 1 guidelines for commercial lands, thereby Protection and Enhancement Act m. Talked to on 2/12/18. reducing the overall risk while rendering the lands and the protections that are offered Rob Hoffman from more attractive to prospective purchasers on a pure there and under the MGA for Canadian Fuels as-is, where is basis. Risk management can be an municipalities that acquire Association 403-266-7567 effective remediation process over a long period of contaminated property under tax time, but the Village as the affected landowner, is robhoffman@canadianfu sale. The Village of Marwayne not agreeable to this slow process. Canadian Fuels withdraws offering the above lots for els.ca. Talked to on Association – advocate for full closure of regulatory 4/26/18 liability, support Risk Management when Tier 1 or 2 sale. constraints. Only can work with Suncor.

VILLAGE OF MARWAYNE

Cheque Register-Summary-Bank

Supplier: 10 To XYLCA

Cheque Dt. 05-Jun-2020 To 05-Jun-2020

Bank : 01 - ATB To 99 - Penny Clearing

MARWAYNE

AP5090 Date :

Jun 05, 2020

Page: 1 Time: 3:04 pm

Seq: Ch

Cheque No.

Status: All

Medium: M=Manual C=Computer E=EFT-PA

Cheque#	Cheque Date	Supplier	Supplier Name	Status	Batch	Medium	Amount
3296	05-Jun-2020	10012	Parkland Industries- Race Trac Gas	Issued	36	С	820.97
3297	05-Jun-2020	ACE	ACE	Issued	36	С	12,593.25
3298	05-Jun-2020	AISL	AMSC Insurance Services Ltd	Issued	36	С	1,393.88
3299	05-Jun-2020	DILCA	Diligent Canada Inc	Issued	36	С	2,947.09
3300	05-Jun-2020	ELEME	Element Materials Technology Canada Inc.	Issued	36	С	137.58
3301	05-Jun-2020	FENC000	Fenced in & Decked Out Ltd.	Issued	36	С	3,780.00
3302	05-Jun-2020	RICCA	Digital Connection Inc.	Issued	36	С	670,83
3303	05-Jun-2020	SHAHAR	Harrower, Shannon	Issued	36	С	50.25
3304	05-Jun-2020	WAGL	Wainwright Assessment Group Ltd	Issued	36	С	681.45
Total Compi	uter Paid :	23,075.30	Total EFT PAP :	0.00	То	tal Paid :	23,075.30
Total Manu	ally Paid :	0.00	Total EFT File:	0.00			

⁹ Total No. Of Cheque(s) ...

VILLAGE OF MARWAYNE Billing Register Report Detailed



UB4110

Page: 28

Date: Jun 02, 2020 Time: 2:12 pm

Report Options

Customer Selection : All

Calculation Type: All

Batch Number

From: [2020060201] To: [2020060201]

Include Billing Transaction From Transaction Maintenance: No Srvc. End Date On/Before: 02-Jun-2020 Final Bills Only: No

Cat	Srvc	Service Description	Count Total Discount	Total Units	Total Amt	Total Cons.	Avg. Cons.
01	ONOFF	Water On/Off	2	3,00	77.90		
01	WBULK	Bulk Water	8	8.00	435.62	20.40	2,55
01	WCOM	Commercial Water	24	24.00	2,325.00	300.00	12.50
01	WIND	Industrial Water	1	1.00	397.00	80.00	80.00
01	WINS	Institutional Water	3	3.00	543.60	84.00	28.00
01	WLF	Water Line Fee	277	277.00			
01	WMUN	Municipal Properties	2	2.00		1.00	0.50
01	WPUB	Public Building Water	9	9.00	389.05	7.00	0.78
01	WRES	Residential Water	236	236.00	20,396.87	2,657.00	11.26
02	SCOM	Commercial Sewer	24	24.00	480.00		
02	SINS	Institutional Sewer	3	3.00	225.00		
02	SPUB	Public Building Sewer	9	9.00	180.00		
02	SRES	Residential Sewer	235	235.00	4,665.17		
03	GINS	Institutional Garbage	3	3.00	33.00		
03	GRES	Residential Garbage	235	235,00	6,181.33		
	Book	000 Totals :	1071	1,072.00	36,329.54	3,149.40	
Γotals			1071	1,072.00	36,329.54	3,149.40	

Municipal Governance

During the COVID-19 Outbreak

Frequently Asked Questions - May 29, 2020

While we continue down the road to recovery together, Alberta Municipal Affairs remains committed to issuing bi-weekly updates that address frequently asked questions as well as provide information on new tools and resources as they become available.

If you would like a specific question answered in an upcoming update, please email your request to ma.lgsmail@gov.ab.ca.

Municipal Affairs Updates

Previous COVID-19 updates are available at www.alberta.ca/municipal-government-resources.aspx

Electronic Meetings

Does the electronic meeting provisions in the Meeting Procedures (COVID-19 Suppression) Regulation enable all of council to meet in person and have the public only attend through an electronic means?

YES. However, to meet the terms of the regulation and be consistent with the May 26, 2020 letter from the Chief Medical Officer of Health, the CAO or a designated officer must also attend electronically. If council and the CAO or designated officer attend in person, the meeting is not considered an electronic meeting.

Municipal Affairs is currently reviewing whether adjustments to the regulation may be required going forward.

The Meeting Procedures (COVID-19 Suppression) Regulation was put in place in response to the COVID-19 public health emergency to ensure meetings could occur in a manner that complied with the social distancing orders. Section 3 of the regulation allows meetings to be held electronically under specific conditions. Given the *MGA* already provides for council members to attend electronically, under the regulation it is the attendance of the CAO or a designated officer that determines if the meeting is an electronic meeting.

When the CAO or a designated officer attends electronically, public participation can be restricted to electronic means only. If the CAO/designated officers and council attend in person, the meeting does not meet the requirements stated in the regulation for an electronic meeting, so members of the public must be allowed to attend in person. Public attendance would need to comply with the social distancing orders with respect to the maximum number in the room and the distancing requirements. Electronic transmission of the meeting could be offered as an additional option for the

Municipal Advisory Services

If you have further questions, please call: 780-427-2225 or toll-free by first dialing 310-0000 or email ma.lgsmail@gov.ab.ca

Municipal Governance during the COVID-19 Outbreak

©2020 Government of Alberta | Published: May 29, 2020 | Page 1



members of the public or meeting participants that exceed the maximum permitted in the meeting room.

Will the electronic meeting provisions contained in the Meeting Procedures (COVID-19 Suppression) Regulation be permanent?

NO. The purpose of the regulation is to enable meetings to occur in a manner that avoids exposing people to COVID-19. While we recognize that the regulation provides alternatives more reflective of current technology, the regulation was not intended to enable councils to meet in the absence of the public beyond the duration of the pandemic. As part of the red tape reduction initiative and review of the *MGA*, consideration may be given to electronic meeting provisions to enable greater flexibility for municipalities, while also maintaining the public's right to participate.

For now, with the provincial relaunch strategy underway, municipalities should be considering ways to transition back to regular procedures, as public health measures are gradually relaxed. Once the pandemic is no longer in effect, municipal meetings will be required to enable in-person public attendance. Electronic transmission of meetings could continue to be offered as an option, but would not replace public attendance requirements.

Emergency Management

If a municipality had a pandemic SOLE in effect when Bill 13: *Emergency Management Act Amendments* came into force, is a new declaration for a pandemic state of emergency required to put in effect the 90 day timeframe?

NO. If a municipality's SOLE declaration states it is specific to a pandemic and it was in effect when Bill 13 was enacted (May 12, 2020), a new declaration is not required; however, the municipality is required to determine/state the duration of the SOLE, which can be extended up to 90 days. If the SOLE declaration did not specifically state it was a pandemic SOLE, a new declaration is required and

must state it is specific to a pandemic to enable the 90-day duration.

If desired, you may renew your SOLE declaration after Bill 13 came into force, and that renewal date would mark the beginning of the 90-day duration for the pandemic SOLE. It is up to each municipality to decide whether or not to let the pandemic SOLE continue or make a new pandemic SOLE declaration.

Policing Costs

Will the province consider the cancellation of invoices for policing costs announced as part of Budget 2019 in recognition of the current reduced fiscal capacity of municipalities as they manage their local response to the COVID-19 pandemic?

NO. While the province has announced a number of supports for municipalities and continues to work with local leaders to monitor concerns and respond accordingly, the elimination of the policing invoice is not under consideration at this time.

Also note that invoices for policing costs are not legislatively designated as a requisition, unlike Education Taxes, Senior's Foundations and Designated Industrial Property Assessment. Given policing costs are not designated as a requisition, there is no authority for municipalities to show policing costs as a separate line item on the municipal property tax bylaw, or to levy a specific tax rate for the collection of revenue to support policing costs. As an invoice to the municipality, policing costs must be included in the municipal budget and funded out of the revenue collected from the general municipal tax rate.

For municipalities wishing to provide information to ratepayers on the impact of increased costs for policing on the municipal budget, it is recommended that an insert be included with tax notices that provides that information, along with any other information council would like to communicate to ratepayers, be it budget related or otherwise.

Municipal Governance during the COVID-19 Outbreak

©2020 Government of Alberta | Published: May 29, 2020 | Page 2



General Questions

As part of Premier Jason Kenney's announcement on April 30, 2020 about the phased reopening of businesses and services, he indicated that a supply of non-medical masks would be available to Albertans for use in situations where physical distancing is not possible. Are these masks going to be available soon?

YES. Planning is underway to make 40 million nonmedical masks available to Albertans as part of the relaunch. Distribution facilities will be identified in many municipalities to increase access for Albertans. Additional information will be made available as further details are announced.

Mask use is not mandatory; however, Albertans are encouraged to wear non-medical masks in public spaces (e.g., transit, grocery stores, etc.) as a way to prevent respiratory droplets from contaminating other people or surfaces. Masks are not a replacement for other public health measures and good hygiene practices such as hand washing and maintaining two-metre physical distancing as much as possible continue to be encouraged for all Albertans. Rules and guidance for the use of masks in crowded spaces, like mass transit, are available on Alberta.ca/masks.

Does publishing documents online meet the legislative requirements to make public documents available when offices remain closed to the public?

YES. Where the *MGA* requires information to be available to the public for public inspection, the Meeting Procedures (COVID-19 Suppression) Regulation enables this to be met by making it electronically available on a municipal website.



Are there guidelines available to assist with reopening municipal playgrounds?

YES. As of May 22, 2020, municipalities may choose to reopen their playgrounds if they are comfortable that the Chief Medical Officer of Health's guidelines on numbers and physical distancing can be met. The reopening of municipal playgrounds requires careful planning on the part of municipalities. Municipalites can put up signage indicating that users are at their own risk and that the municipality does not accept any liability. You should consult with your legal counsel if you need information about liability. To support municipalities in adapting current practices, the Government of Alberta has released guidance on outdoor activities, including playgrounds. This guidance is available at https://www.alberta.ca/assets/documents/covid-19relaunch-guidance-playgrounds.pdf. Please note, using playgrounds does have some risks, and children may find it difficult to avoid touching their eyes, nose, and mouth. Under the direction of the Chief Medical Officer of Health, the Government of Alberta is also advising Albertans to wear facemasks as an extra measure to prevent the spread of COVID-19 in the community.

Additional Resources

Alberta municipal associations continue to provide comprehensive resources to assist members during the pandemic. The Alberta Urban Municipalities Association has developed a webpage to act as a quick first reference with links to credible sources for up-to-date information at https://auma.ca/business-services/employee-benefits/employers/covid-19. The Rural Municipalities of Alberta's COVID-19 response hub is accessible via https://rmalberta.com/about/covid-19-response-hub/.

The Federation of Canadian Municipalities continues to compile a list of links and resources for municipalities. https://fcm.ca/en/resources/covid-19-resources-municipalities.

Municipal Governance during the COVID-19 Outbreak

©2020 Government of Alberta | Published: May 29, 2020 | Page 3



From: <u>Crystal Zevola</u> on behalf of <u>Dan Rude</u>

Subject: Community engagement in the age of COVID-19

Date: June 5, 2020 11:20:16 AM **Attachments:** image001.png

image001.png image002.png image003.png image004.png

Hello Mayors & Councillors,

Our members have always incorporated citizen engagement in municipal governance, providing a means for incorporating community values, interests, and needs into decisions that affect lives. COVID-19 has only made this type of engagement more difficult.

To assist, the Elected Officials Education Program (EOEP) has worked hard to create a remote offering of our course: Council's Role in Public Engagement. It is designed to help municipalities overcome common barriers and risks associated with engagement and policy development. It focuses on the importance of meaningful citizen engagement in building strong, vibrant communities.

The course is offered through four (4) weekly online interactive sessions on **June 25 (2:30pm to 4:30pm)**, **July 2 (2:30pm to 4:00pm)**, **July 9 (2:30pm to 4:00pm)**, and **July 16 (2:30pm to 4:00pm)**.

To help with the pandemic conditions, the fee for this course will be reduced from the standard EOEP course fee to \$200.

I strongly encourage you to take this course. Click here to find out more information and to register.

Best regards,

Dan Rude | Chief Executive Officer ALBERTA URBAN MUNICIPALITIES ASSOCIATION

D: 780.431.4535 | C: 780.951.3344 | E: <u>drude@auma.ca</u> Alberta Municipal Place | 300-8616 51 Ave Edmonton, AB T6E 6E6

Toll Free: 310-AUMA | 877-421-6644 | www.auma.ca





This email and any files transmitted with it are confidential and intended solely for the use of the individual or entity to whom they are addressed. If you have received this email in error please notify the sender. This message contains confidential information and is intended only for the individual named. If you are not the named addressee, you should not disseminate, distribute or copy this email.





Council's Role in Public Engagement June 25, July 2, July 9, July 16 Online delivery | \$200

Village of Marwayne From: "Shannon Harrowe Subject: FW: Dod attack June 2, 2020 11:36:57 AM Date: Please see below.

Shannon Kennedy Administrative Assistant Village of Marwayne

Box 113 210-2nd Ave South

Marwayne, AB T0B 2X0 780-847-3962 or fax 780-847-3324 email: marwayne@mcsnet.ca

From: Maureen Germsheid <squirty14@hotmail.ca>

Sent: June 2, 2020 11:34 AM To: marwayne@mcsnet.ca Subject: Dod attack

■ TELUS 🖘

8:54 AM

91%





the Village of Marwayne's Public Works Foreman responded to an attack on two (2) women, two (2) bylaw No. 557-17. At approximately 7:15 p.m., babies and a young male infant by two (2) of your dogs whom were at large in the back alley behind

As a result of this incident, I am hereby declaring two (2) of your dogs dangerous under Bylaw No. 557-17 (attached hereto for your reference). As a result of this declaration, you must comply with all requirements under Section 16 of Bylaw No. 557-17, including the display of "Dangerous Dog" signage at all entrances of your property on or before June 26", 2020. Failure to comply with all of the requirements under Section 16 will result in additional fines and/or enforcement under the *Dangerous Dogs Act*.

In addition to complying with the provisions set forth above, you must also remit payment to the Village of Marwayne by cash, cheque, or online banking in the amount of \$990.00 as per the enclosed Municipal Bylaw Tag #2020-01. Failure to remit payment may result in additional fees and interest charges.

Should you wish to appeal my decision, you may do so by submitting a request in writing to the Village of Marwayne within fourteen (14) days of this letter.

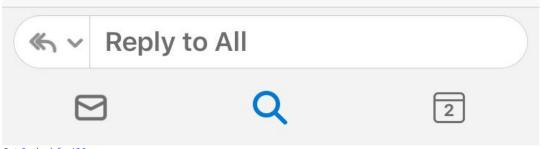
Chief Administrative Officer

ncl. Municipal Tag #2020-01 & Bylaw No. 557-17

I am writing you this letter to appeal your

decision on my animals being labelled as dangerous dogs I would like some evidence pertaining to the incidence of the dogs being charged these are not dangerous dogs

Get Outlook for iOS



Get Outlook for iOS