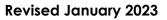


# VILLAGE OF MARWAYNE

## **Residential Investment Opportunities**





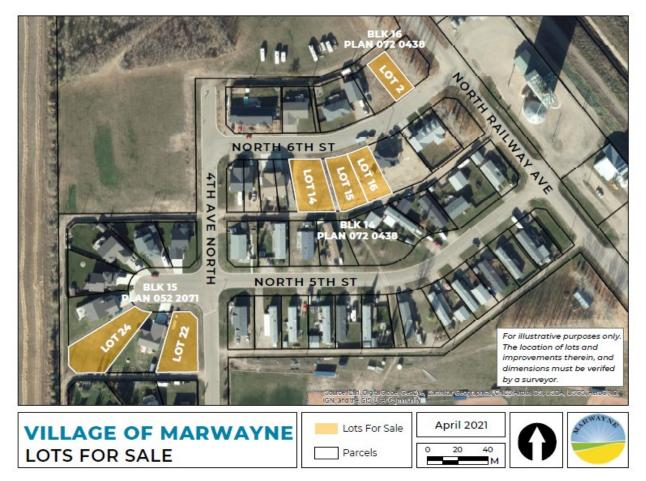
### Table of Contents

| Available Lots for Sale     | 3   |
|-----------------------------|-----|
| Lot Pricing                 | 3   |
| Lot Sizes                   | 4-5 |
| Contact                     | 6   |
| Land Use Bylaw District     | 6   |
| Land Use Bylaw District Map | 7   |



#### Available Lots for Sale

The Village of Marwayne currently has six (6) residential lots for sale:



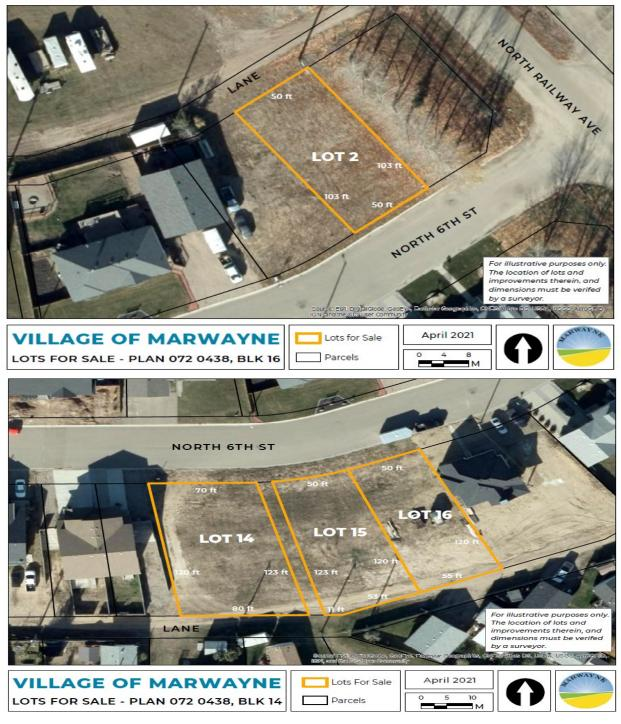
#### Lot Pricing

| LOT(S) | ADDRESS                      | WIDTH (ft) | DEPTH (ft) | PRICE    |
|--------|------------------------------|------------|------------|----------|
| 2      | 416 6 <sup>th</sup> Street   | 50         | 103        | \$24,995 |
| 14     | 407 6 <sup>th</sup> Street   | 70         | 120        | \$34,995 |
| 15     | 409 6 <sup>th</sup> Street   | 50         | 120        | \$29,995 |
| 16     | 411 6 <sup>th</sup> Street   | 50         | 120        | \$29,995 |
| 22     | 501 N 5 <sup>th</sup> Street | 36         | 140        | \$38,995 |
| 24     | 505 N 5 <sup>th</sup> Street | 40         | 170        | \$51,995 |

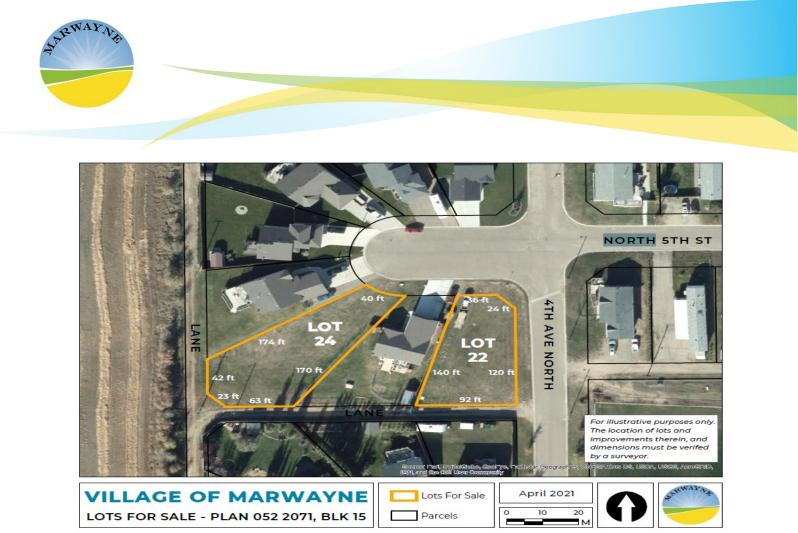


#### Lot Sizes

The following map outlines the lot sizes of the six (6) available lots for sale within the Village of Marwayne.



A: Box 113 – 210 2<sup>nd</sup> Avenue South Marwayne AB TOB 2X0 P: 780-847-3962 E: admin@marwayne.ca



#### Contact

The Village of Marwayne has retained the services of Remax Lloydminster for the sale of our residential lots. For more information or to schedule a viewing, please contact Amanda Warner at (780) 872-6380 or via email at <u>amandawarner@shaw.ca</u>.

#### Village of Marwayne Land Use Bylaw Districts

Lots 3, 14, 15, 16, 22 and 24 form part of the Single Dwelling Residential District in accordance with the Village of Marwayne's Land Use Bylaw No. 572-19. The general purpose of this district is to allow development of low-density residential development in the form of single detached dwellings, with provisions for complimentary uses such as semi-detached dwellings.



#### Permitted Uses

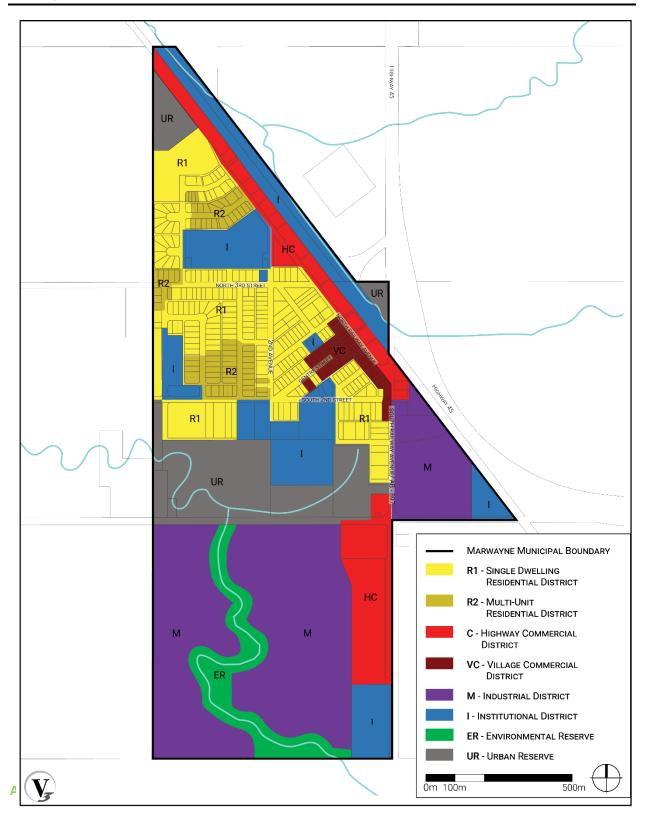
| (a) | Accessory Buildings or Uses |
|-----|-----------------------------|
| (b) | Parks                       |
| (C) | Semi-Detached Dwelling      |
| (d) | Single Detached Dwelling    |

| Discretionary Uses |                       |  |
|--------------------|-----------------------|--|
| (a)                | Basement Suite        |  |
| (b)                | Bed and Breakfast     |  |
| (C)                | Child Care Facilities |  |
| (d)                | Day Home              |  |
| (e)                | Duplex Dwelling       |  |
| (f)                | Home Occupation       |  |
| (g)                | Manufactured Home     |  |
| (h)                | Mobile Home           |  |
| (i)                | Modular Home          |  |
| (j)                | Place of Worship      |  |
| (k)                | Public Use            |  |
|                    |                       |  |

| Regulation                                 | Provision        |
|--|------------------|
| (a) Lot area (minimum)                     | 465m² (5,000ft²) |
| (b) Lot width (minimum)                    | 15m (50ft)       |
| (c) Front yard (minimum)                   | 6.1m (20ft)      |
| (d) Rear yard (minimum)                    | 6.1m (20ft)      |
| (e) Side yard (minimum)                    |                  |
| for all lots more than 15m (50ft) in width | 1.5m (5ft)       |
| on corner sites abutting roads             | 4.5m (10ft)      |
| (f) Building Heights (maximum)             |                  |
| principal building                         | 12m (39.4ft)     |
| accessory building                         | 5m (16.4ft)      |
| (g) Site coverage (maximum)                |                  |
| principal building                         | 30%              |
| accessory building                         | 10%              |



#### Village of Marwayne Land Use Bylaw Districts Map



Page 7